

FLUVANNA COUNTY PLANNING COMMISSION WORK SESSION AND REGULAR MEETING AGENDA Circuit Courtroom, Fluvanna Courts Building

December 12, 2016

6:00 PM (Courthouse)

7:00 PM (Courthouse)

TAB AGENDA ITEMS

WORK SESSION

A - CALL TO ORDER, PLEDGE OF ALLEGIANCE

B – PLANNING DIRECTOR COMMENTS

C – WORK SESSION

Columbia Zoning Discussion

D-- ADJOURN

REGULAR MEETING

1 - CALL TO ORDER, PLEDGE OF ALLEGIANCE, MOMENT OF SILENCE

2 - DIRECTOR'S REPORT

3 – PUBLIC COMMENTS #1 (3 minutes each)

4 – MINUTES

Minutes of November 14, 2016

5 – PUBLIC HEARING

None

6 - PRESENTATIONS

Meeting Dates Realignment Proposal

7 - SITE DEVELOPMENT PLANS

SDP 16:16 Fluvanna Self Storage – Brad Robinson, Senior Planner

SDP 16:17 Colonial Circle Phase 1 – Brad Robinson, Senior Planner

8 – SUBDIVISIONS

None

9 - UNFINISHED BUSINESS

None

10 - NEW BUSINESS

Discussion of Family Subdivision Requirements

11 - PUBLIC COMMENTS #2 (3 minutes each)

12 – ADJOURN

Fluvanna County... The heart of central Virginia and your gateway to the future!

For the Hearing-Impaired – Listening device available in the Board of Supervisors Room upon request. TTY access number is 711 to make arrangements. For Persons with Disabilities – If you have special needs, please contact the County Administrator's Office at 591-1910.

Planning/Zoning Administrator Review

Fluvanna County... The heart of central Virginia and your gateway to the future!

For the Hearing-Impaired – Listening device available in the Board of Supervisors Room upon request. TTY access number is 711 to make arrangements. For Persons with Disabilities – If you have special needs, please contact the County Administrator's Office at 591-1910.

PLEDGE OF ALLEGIANCE

I pledge allegiance to the flag of the United States of America and to the Republic for which it stands, one nation, under God, indivisible, with liberty and justice for all.

<u>ORDER</u>

- 1. It shall be the duty of the Chairman to maintain order and decorum at meetings. The Chairman shall speak to points of order in preference to all other members.
- 2. In maintaining decorum and propriety of conduct, the Chairman shall not be challenged and no debate shall be allowed until after the Chairman declares that order has been restored. In the event the Commission wishes to debate the matter of the disorder or the bringing of order; the regular business may be suspended by vote of the Commission to discuss the matter.
- 3. No member or citizen shall be allowed to use abusive language, excessive noise, or in any way incite persons to use such tactics. The Chairman shall be the judge of such breaches, however, the Commission may vote to overrule both.
- 4. When a person engages in such breaches, the Chairman shall order the person's removal from the building, or may order the person to stand silent, or may, if necessary, order the person removed from the County property.

PUBLIC HEARING RULES OF PROCEDURE

1. PURPOSE

- The purpose of a public hearing is to receive testimony from the public on certain resolutions, ordinances or amendments prior to taking action.
- A hearing is not a dialogue or debate. Its express purpose is to receive additional facts, comments and opinion on subject items.

2. SPEAKERS

- Speakers should approach the lectern so they may be visible and audible to the Commission.
- Each speaker should clearly state his/her name and address.
- All comments should be directed to the Commission.
- All questions should be directed to the Chairman. Members of the Commission are not expected to respond to questions, and response to questions shall be made at the Chairman's discretion.
- Speakers are encouraged to contact staff regarding unresolved concerns or to receive additional information.
- Speakers with questions are encouraged to call County staff prior to the public hearing.
- Speakers should be brief and avoid repetition of previously presented comments.

3. ACTION

- At the conclusion of the public hearing on each item, the Chairman will close the public hearing.
- The Commission will proceed with its deliberation and will act on or formally postpone action on such item prior to
 proceeding to other agenda items.
- Further public comment after the public hearing has been closed generally will not be permitted.

Fluvanna County...The heart of central Virginia and your gateway to the future!

For the Hearing-Impaired – Listening device available in the Board of Supervisors Room upon request. TTY access number is 711 to make arrangements. For Persons with Disabilities – If you have special needs, please contact the County Administrator's Office at 591-1910.



COUNTY OF FLUVANNA

"Responsive & Responsible Government"

132 Main Street P.O. Box 540 Palmyra, VA 22963 (434) 591-1910 Fax (434) 591-1911 www.fluvannacounty.org

To: Fluvanna County Planning CommissionFrom: Jason Stewart, AICPDate: December 12, 2016Re: Planning Director's Report

Board of Supervisors Actions:

<u>December 7, 2016</u>

None

December 20, 2016

I. SUP 16:11 – Gardenkeepers of Virginia, LLC– A request for a Special Use Permit to authorize a Landscape Materials Supply use with respect to 4.0 acres of Tax Map 10, Section A, Parcel 33. The property is located on James Madison Highway (State Route 15), approximately 400 ft south of the intersection of Union Mills Road (State Road 616) and James Madison Highway. The parcel is zoned A-1 Agricultural, General. The parcel is within the Rural Residential Community Planning Area and the Columbia Election District.

Board of Zoning Appeals Actions:

None

Technical Review Committee for December 8, 2016:

- I. <u>ZMP 16:07 Foster Fuels Rezoning</u>- A request to rezone, from I-1 Industrial, Limited to I-2 Industrial, General, 1.53 acres of Tax Map 5, Section 23, Parcel 8. The property is located in the Zion Crossroads Industrial Park between Industrial Way and Troy Road (State Route 631), approximately 0.46 miles south of the intersection of Richmond Road (U.S. Route 250). The parcel is within the Zion Crossroads Community Planning Area and the Columbia Election District.
- II. <u>SUP 16:12 Foster Fuels Propane Tank</u>- A request for a special use permit to install a petroleum distribution facility, with respect to 1.53 acres of Tax Map 5, Section 23, Parcel 8. The property is located in the Zion Crossroads Industrial Park between Industrial Way and Troy Road (State Route 631), approximately 0.46 miles south of the

intersection of Richmond Road (U.S. Route 250). The parcel is zoned I-1 and within the Zion Crossroads Community Planning Area and the Columbia Election District.

- III. SDP 16:08 Southern Development Dental Office- A request for sketch plan approval for a Dental Office, with respect to 3.25 acres of tax map 17A, Section 1, Parcel E. The office is to be located in an existing vacant building which is 26.7' x 81.7', approximately 2,160 sq ft, and one-story in height. The property is located in Nahor Village, at the intersection of Nahor Manor Road (State Rt. 636) and Thomas Jefferson Parkway (State Route 53). The parcel is zoned R-3 Residential Planned Community, and is within the Rivanna Community Planning Area and Cunningham Election District.
- IV. <u>ZMP 16:06 Roy Simmons Industrial Rezoning</u>- A request to rezone, from A-1 Agricultural, Limited to I-2 Industrial, General, 10.5 acres of Tax Map 4, Section A, Parcel 109. The property is located in the Zion Crossroads Industrial Park, approximately 1,400 ft west of the intersection of Richmond Road (Route 250) and Blue Ridge Dr. (State Route 708). The parcel is within the Zion Crossroads Community Planning Area and the Palmyra Election District.

FLUVANNA COUNTY PLANNING COMMISSION WORK SESSION MEETING MINUTES Circuit Court Room--Fluvanna County Courts Building November 14, 2016 6:00 p.m.

MEMBERS PRESENT:	Barry Bibb, Chairman Ed Zimmer, Vice Chairman Donald Gaines Lewis Johnson
ALSO PRESENT:	Jason Stewart, Director Planning and Zoning Brad Robinson, Senior Planner James Newman, Planner Fred Payne, County Attorney Stephanie Keuther, Senior Support Assistant
Absent:	Howard Lagomarsino Tony O'Brien, Board of Supervisors Representative

Open the Work Session: (Mr. Barry Bibb, Chairman) Pledge of Allegiance followed by a Moment of Silence.

Director Comments: None

Mr. Stewart: Mr. Newman will be presenting sign ordinances from other neighboring localities and comparing them.

Mr. Newman: We have been provided the 2016 business quorum, the business community has said the business sign and temporary sign ordinance is not helpful to them.

It was recommended that we Increase tier development and to have different sign regulation for different locations. It was also mentioned to have seasonal brief activity.

Mr. Stewart: Does anyone recall why the six feet high restriction was put in place?

Mr. Bibb: Are you recommending a 8ft restriction?

Mr. Newman: Talks in depth about the sign heights and requirements of other localities.

Mr. Bibb: Are there any suggestions about the sign regulation heights?

Mr. Payne: Signs seem to be uniquely subjective to competition. Signs serve two purposes they show what's being advertised, and whoever owns the sign or wants to get to it. However you have to protect against traffic hazards. Trying to see a small sign while driving for example on Route 15 would be a traffic hazard. Signs need to be big enough to serve the purpose but not to over power. Other places have bigger commercial spaces, we don't have that. You need to determine what's useful. We distinguish on the bases of the content. Whatever you decide they will have to conform to it. **Mr. Bibb:** Like the monument signs, you have a park with 7 to 8 businesses where there larger yet they continue to get smaller and smaller.

Mr. Payne: Signs do need to be legible.

Mr. Bibb: Do we have any violations currently? I know I have seen some. They may have been grandfathered in.

Mr. Stewart: We could do some type of overlay. We really don't know until we know what type of business is going in there.

Mr. Bibb: When you have a monument sign it tends to be much neater.

Mr. Payne: Rather than any particular number look at what solves the problem.

Mr. Zimmer: These businesses feel it's too much. We need to take in to account this perception

Mr. Bibb: Looking at the sheet Louisa appears to be double our requirements. We're trying to balance between businesses and the community.

Mr. Payne: A good way to approach may be through the speed limits.

Mr. Bibb: Looking for the sign and trying to turn into the turning lanes is what makes it hard. I would suggest the planning department look into whether we need to change minutely, in the middle or a lot and then run these by Mr. Payne due to the ordinances.

Mr. Zimmer: I agree. Different areas need different restrictions.

Mr. Gains: We at least need to be up to the Louisa guidelines.

Mr. Johnson: We still need consistency within the county so businesses don't feel were being unfair.

Mr. Stewart: We can get a more in depth look into Louisa.

Mr. Gains: If we did an overlay how would that work?

Mr. Payne: If you did do that you should have specific basis.

Mr. Bibb: I would like yall to examine the other localities more closely.

Mr. Stewart: We will come back with some other options.

Adjourn

Chairman Bibb adjourned the Planning Commission Work Session meeting of November, 2016 at 6:50p.m.

Minutes recorded by Stephanie Keuther, Senior Program Support Assistant.

Barry A. Bibb, Chairman Fluvanna County Planning Commission

FLUVANNA COUNTY PLANNING COMMISSION REGULAR MEETING MINUTES Circuit Court Room--Fluvanna County Courts Building November 14, 2016 7:00 p.m.

MEMBERS PRESENT:	Barry Bibb, Chairman Ed Zimmer, Vice Chairman Donald Gaines Lewis Johnson						
ALSO PRESENT:	Jason Stewart, Director Planning and Zoning Brad Robinson, Senior Planner James Newman, Planner Fred Payne, County Attorney Stephanie Keuther, Planning Department Senior Support Assistant						
Absent:	Howard Lagomarsino						
	Tony O'Brien, Board of Supervisors Representative Absent						
Open the Regular Session at 7pm (Mr. Barry Bibb, Chairman) The Pledge of Allegiance followed by a Moment of Silence.							

Director's Report: Mr. Stewart Board of Supervisors Actions:

November 2, 2016

None

November 16, 2016

None

Board of Zoning Appeals Actions:

None

Mr. Bibb: What's the update for Poplers Ridge? We denied it but the Board of Supervisors approved it and gave them 18 months to start this project which they have not done.

Mr. Stewart: We haven't had any contact with them.

Mr. Bibb: Do we need to take any actions with the board of supervisors? Mr. Stewart, I will double check and get back to you.

Technical Review Committee for November 10, 2016:

- I. <u>SDP 16:16 Fluvanna Self Storage</u> A site development plan request to construct two selfstorage buildings, site entrance and travelways on Tax Map 9, Section A, Parcel 9. The property is located on the south side of Lake Monticello Road (State Route 618), approximately ½ mile northwest of its intersection with Ashlawn Boulevard (The Main Gate to Lake Monticello). The property is zoned B-1 Business, General and located within the Palmyra Election District and the Rivanna Community Planning Area. (*Previous submittal in April has been withdrawn*).
- II. <u>SDP 16:17 Colonial Circle Phase 1</u> A site development plan request to construct a 32,500 shopping center on a portion of Tax Map 8, Section A, Parcel A14A. The property is located on the north side of the intersection of Thomas Jefferson Parkway (State Route 53) and Lake Monticello Road (State Route 618). The property is zoned B-1 Business, General and A-1 Agricultural, General and is located within the Palmyra Election District and the Rivanna Community Planning Area.

Public Comments:

None

Approval of Minutes

Minutes of October 26, 2016 meeting:

Motion to approve the minutes of October 26, 2016 as written with the exception of correction to the vice chairman listed as Mr. Johnson to Mr. Zimmer.

Motion to approve by Mr. Johnson seconded by Mr. Gains. **Motion carried a vote of 3-1-1 Approved:** Mr. Bibb, Mr. Johnson, and Mr. Gains Abstain: Mr. Zimmer Absent: Mr. Lagomarsino

Minutes of September 28, 2016 meeting:

Motion to approve the minutes of September 28, 2016 as written with the exception of correction to the vice chairman listed as Mr. Johnson to Mr. Zimmer.

Motion to approve by Mr. Zimmer seconded by Mr. Johnson. Motion carried a vote of 4-0-1 Approved: Mr. Bibb, Mr. Zimmer, Mr. Johnson, and Mr. Gains Abstain: None Absent: Mr. Lagomarsino

Public Hearing:

SUP 16:11 Gardenkeepers of Virginia LLC A presentation was conducted by Mr. Newman, County Planner.

A request for a Special Use Permit to authorize a Landscaping Materials Supply use with respect to 4.0 acres of Tax Map 10, Section A, Parcel 33. Landscaping Materials Supply business currently operates on site without special use permit. Applicant is attempting to comply with the law by applying for this Special Use Permit, hence the use of the word '*authorize*' in the Requested Action stated above.

Conditions

- 1.) Prior to proposed development of the site, a site development plan that meets the requirements of the Fluvanna County Zoning Ordinance, must be submitted for review and approval;
- 2.) Meeting all VDOT and Health Department requirements;
- 3.) Any lighting will not be directed toward adjacent properties and will be limited in nature.
- 4.) All screening shall be maintained in a condition acceptable to the County;
- 5.) Outside storage of materials and machinery shall be screened from the public rights-of-way with either architectural or vegetative screening as approved by the County;

- 6.) Retail business hours of operation shall be limited to: 7AM-6PM, Monday-Sunday. Staff hours of operation may vary beyond this (including setup, cleanup, work on site).
- 7.) The Board of Supervisors, or representative, reserves the right to inspect the business for compliance with these conditions at any time.
- 8.) The use of a greenhouse for commercial purposes shall not be allowed, except if a Special Use Permit for such use is granted. Non-commercial greenhouses are currently allowed by-right in A-1 Zoning.

Mr. Bibb: So this business is already in use? Do we have letters of support? Mr. Newman, Yes **Mr. Johnson** Any apposed?

Mr. Newman: No. The fire chief had some concerns so they have mulched in the areas of concerns. **Applicant:** Catherine Grey, I'm a gardener I employ 4 people and looking to expand. I'm hoping you will approve this special use permit.

Public comments:

None

Mr. Zimmer recommended approval of SUP 16:11 Gardenkeepers of Virginia LLC, seconded by Mr. Gains. Motion to approve carried with a vote of 4-0-1 Approved: Mr. Bibb, Mr. Zimmer, Mr. Johnson, and Mr. Gains Abstain: None Absent: Mr. Lagomarsino

SDP 16:03 Fork Union Military Academy A presentation was conducted by Mr. Newman, County Planner.

A request for approval of a sketch plan for parking, sidewalk, and roadway improvements and additions with respect to 56.42 acres of Tax Map 51, Section A, Parcels 121 and 117. The subject property is located on the east side of James Madison Highway (Route 15), at the terminus of Cedar Bend Drive, approximately 700 feet southeast of the intersection of Richmond Road (Route 250) and James Madison Highway.

According to the submitted plan, the applicant is proposing to construct two (2) asphalt parking lots, several concrete walkways, and the removal of some existing curbs and asphalt. A new roundabout would be installed, connecting Fraley Lane to Fraley Circle as well as to one of the new parking lots. A new road is proposed east of Jacobson Hall, to connect Academy Road to Pettit-Foster Lane. A parking lot will be constructed next to this road. According to the engineering plan dated October 24, 2016, this project includes the construction of 1,000 linear feet of paved roadway, parking, and sidewalk improvements.

This entire site development plan is based on modifying existing roads and sidewalks, and creating new roads, sidewalks, and parking lots. A total of 71 parking spots are proposed for the new parking lots being constructed.

Recommended Conditions:

- 1.) Meeting all final site plan requirements which include, but are not limited to, providing parking and handicap requirements, landscaping, tree protection, and outdoor lighting plans;
- 2.) Meeting all applicable erosion and sedimentation control requirements;
- 3.) Meeting all VDOT requirements.

Mr. Bibb: Did they meet all the fire department comments? Are there weight requirements? **Mr. Newman:** Yes, the fire chief and Vdot are satisfied.

Applicant: Scott Burhoe President, This is really about the safety and security for the students. The traffic circle would be pedestrian only. This proposal is less about beautifying and more about safety.

Public Comments

None

Mr. Johnson recommended approval of SDP 16:03 Fork Union Military Academy, seconded by Mr. Zimmer. A motion to approve carried with a vote of 4-0-1 Approved: Mr. Bibb, Mr. Zimmer, Mr. Johnson, and Mr. Gains Abstain: None Absent: Mr. Lagomasino

Unfinished Business:

ZMP 16:02 Rivanna Heights A presentation was conducted by Mr. Newman, County Planner. A request to rezone from A-1, Agricultural General, to R-3, Residential Planned Community, with respect to 13.81 acres of Tax Map 18, Section A, Parcel 10. The property is located on South Boston Road, roughly 1,000 feet south of the intersection of South Boston Road (State Route 600) and Lake Monticello Road (State Route 618). The parcel is within the Rivanna Community Planning Area and the Palmyra Election District.

Applicant, Brian Chambers: At the last planning commission meeting the primary concerns were emergency vehicle access. Our aim is to meet all safety requirements so to avoid emergency congestion.
Mr. Bibb: Thank you; you have addressed all our concerns. What I did discover is people traveling are not obeying the speed limit. I have mention before of the possibility of changing from 45 to 35
Mr. Gains: They won't change or reduce the speed until state or sheriff's office makes an example as a reminder.

Mr. Bibb: Yes, however there going to provide a spot for emergency vehicles to sit at. **Mr. Bibb & Mr. Zimmer:** Commend the applicant for addressing all the concerns.

Mr. Zimmer recommended approval of ZMP 16:02 Rivanna Heights, seconded by Mr. Johnson. A motion to approve carried with a vote of 4-0-1 Approved: Mr. Bibb, Mr. Zimmer, Mr. Johnson, and Mr. Gains Abstain: None Absent: Mr. Lagomarsino

Continued discussion for CIP

Mr. Bibb: Are there any additional comments other than what we have already discussed? **Mr. Zimmer:** (To the fire Official) I noticed you have ranked everything as being a 1 (one).

Fire Official: I rolled over previous items from last year that was pushed back.

Mr. Bibb: I'm ok with the ranking most are from previous years. Are schools painting supplies really a CIP item?

Mr. Dahl: I do think it should be an MRR item.

Mr. Zimmer: At what point does it really matter where it goes on the spreadsheet?

Mr. Bibb: Should we suggest this to the board of supervisors? How do they know how much paint they will need for future years? Is it just a place holder for FY2018?

Mr. Gains: I think the ranking is good. My question is with the signs, will we be able to move these amounts up so were not looking to rank so many items in the CIP.

Mr. Bibb: I suggest making a motion for ranking at a minimum of \$20,000.

Mr. Dahl: We looked back into the budget; \$20,000 has been the standard.

Mr. Dahl: I agree \$20,000 is a low threshold. With your recommendation they may raise the amount. **Mr. Bibb:** \$18,000 for a new admin building wouldn't it be more cost effective to pay on over the years? I don't know that we can recommend that amount without it being cost effective.

Mr. Dahl: It's put out there as an estimate because the county does have a lot of older buildings versus renovating it.

Mr. Bibb: It's been talked about a loan over a couple year span of \$750,000 to spend on the treasures office, where the wiring is old and some still is.

That's something that the Board of Supervisors need to have a study about not the Planning Commission we don't know enough about it. We recommend they study this as far as all the repairs versus new. I'm not sure of the ins and outs as far as moving the departments all around.

Mr. Bibb: Do we need to make a note about the technology and admin building, should they be in the regular budget.

Mr. Gains: I disagree I think the technology should be in the CIP.

Mr. Zimmer: There's good for both as far as the Board of Supervisors. They would have more control over the spending.

Mr. Bibb: Note that we have discussed it and were ok with either way.

Are there any other comments from staff? We are now ready to send the ranking system to the Board of Supervisors.

Mr. Stewart: Keep in mind we still have to have a public hearing on these items.

New Business

None

Public Comments None

Adjourn

Chairman Bibb adjourned the Planning Commission Work Session meeting of November 14, 2016 at 7:49 p.m.

Minutes recorded by Stephanie Keuther

Barry A. Bibb, Chairman Fluvanna County Planning Commission

Line Number Code Name ID# **Amount Received** SUBDIV Subdivision & Plat Review BSP16010 \$50.00 \$50.00 Sum: 10000013-318316 Rezoning ZMP16006 \$1,528.00 \$1,528.00 Sum: 10000013-318319 Sign Permit SIGNPT MSC16009 \$155.00 ZMP16006 \$90.00 \$245.00 Sum: 10000013-318333 CEASF **Conservation Easement** EST16001 \$750.00 \$750.00 Sum: 10000013-318337 SITEPL Site Plan Review SDP16016 \$150.00 \$150.00 Sum: 10000013-318341 SUBDIV Subdivision & Plat Review SUB16031 \$100.00 SUB16032 \$225.00 SUB16033 \$100.00 SUB16034 \$225.00 \$650.00 Sum: 10000013-318342

Transmittal Report November 2016

Tuesday, December 06, 2016

Line Number	Code	Name	ID#	Amount Received
	SPUSEP	Special Use Permits		
			ZUP16014	\$200.00
			SUP 04-022	\$200.00
			Sum:	\$400.00
			Total	\$3,773.00

BUILDING INSPECTIONS MONTHLY REPORT

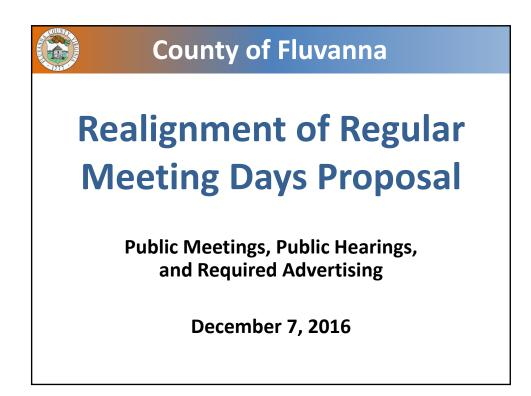
County of Fluvanna

 Building Official:
 Period:

 Florin Moldovan
 Nov-2016

Category	Year	Jan	Feb	Mar	Apr	May	Jun	Jul	Aug	Sep	Oct	Nov	Dec	TOTAL
						BUILDIN		S ISSUED						
NEW - Single	2014	7	1	4	6	9	16	5	12	6	8	4	9	87
Family	2015	4	5	10	9	12	12	14	13	2	4	7	3	95
Detached	2016	11	11	8	15	9	18	6	5	9	2	6		100
		-	-	6	-	<u>^</u>	2	<u>^</u>		-	-	-	-	
NEW - Single	2014	0	0	6	0	0	0	0	0	0	0	2	0	8
Family Attached	2015	2	0	0	0	0	0	0	2	0	0	0	0	4
	2016	0	0	0	0	0	0	0	0	0	0	2		2
	2014	0	1	1	0	0	1	1	0	1	0	0	0	5
NEW - Mobil Homes	2015	0	0	0	0	1	1	0	2	0	0	0	0	4
	2016	0	1	0	0	0	0	0	1	0	0	0		2
	2014	22	12	17	29	31	28	18	28	31	36	25	25	302
Additions and	2014	22	30	38	29	21	30	22	28	23	27	35	18	302
Alterations	2015	13	10	31	20	29	29	15	32	31	28	27		272
E														
Accessory	2014	2	0	2	0	4	1	3	5	1	2	2	1	23
Buildings	2015	4	4	3	4	1	0	0	2	6	0	0	3	27
	2016	3	4	4	6	2	2	1	2	1	3	3		31
	2014	0	0	0	1	0	0	0	0	0	0	0	1	2
Swimming Pools	2015	0	0	0	0	0	0	0	1	1	0	0	0	2
POOIS	2016	0	0	0	0	0	1	1	0	0	1	1		4
Commercial/	2014	0	0	0	0	0	2	1	0	0	0	0	1	4
Industrial Bldgs	2015	1	0	0	0	0	0	2	0	0	1	1	1	6
	2016	0	0	2	2	0	0	1	0	1	1	1		8
Land	2014	8	1	10	4	8	16	3	10	5	9	6	10	90
Disturbing	2015	6	5	9	10	10	12	15	16	3	5	10	5	106
Permits	2016	12	11	8	14	10	17	7	6	11	3	9		108
	2014	39	14	30	36	44	48	28	45	39	46	33	37	431
TOTAL	2015	32	39	50	41	35	43	38	45	32	32	43	25	456
PERMITS	2016	27	26	45	50	40	50	24	40	42	35	40	0	419
	2014	1 002 200	453,326	1 792 002	BU 2,540,111	2,570,600	UES FOR P 3,119,333	ERMITS ISS		1 252 474	1 022 260	1 461 600	2 562 400	\$ 22 091 470
TOTAL BUILDING	2014 2015	1,902,399 1,384,631	453,326	1,783,992 2,916,520	3,567,237	2,999,918	4,280,357	1,724,192 5,272,378	2,586,705 3,107,731	1,353,471 2,625,563	1,922,260 2,203,913	1,461,680 1,931,893		\$ 23,981,478 \$ 38,103,260
VALUES	2013	1,817,981	2,555,455	5,552,458	3,711,821	2,447,891	5,181,921	3,611,179		3,089,971	1,889,279	2,028,590		\$ 33,704,329
	2010	1,017,501	2,333,433	5,552,750	5,7 11,021				1,017,703	5,005,571	1,000,210	2,020,000	0	, 00, 04, 3ES
				-			TIONS CON	I		-	-			
TOTAL	2014	135	149	103	180	113	168	173	148	155	167	112	162	1765
INSPECTIONS	2015	105	137	146	214	113	232	193	181	208	206	149	149	2033
	2016	116	91	153	157	155	214	249	230	197	181	184		1927
		40.450	40.000	440.044	444 604	A44 000	440.050	46.040	440.040	40.000	444 600	40 710	444 5 60	¢ 124.0CF

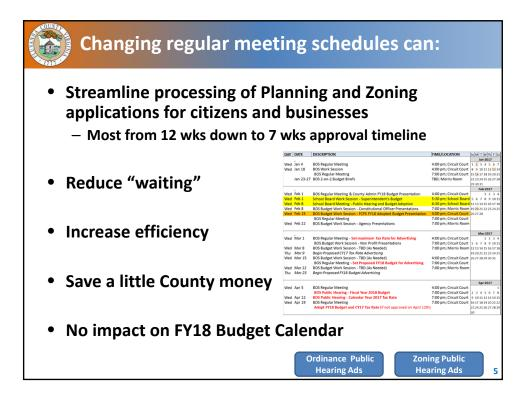
						FE	ES COLLEC	TED						
D. Heller	2014	\$9,160	\$2,655	\$10,041	\$11,601	\$11,808	\$18,950	\$6,913	\$12,848	\$8,080	\$11,602	\$9,740	\$11,568	\$ 124,965
Building Permits	2015	\$6,731	\$8,351	\$13,711	\$16,037	\$13,508	\$16,628	\$14,931	\$18,895	\$10,411	\$8,558	\$10,381	\$9,575	\$ 147,717
i crimita	2016	\$11,850	\$11,954	\$11,576	\$14,889	\$8,447	\$18,588	\$12,947	\$7 <i>,</i> 537	\$11,285	\$12,548	\$8,361		\$ 129,980
Land	2014	\$2,125	\$1,225	\$2,400	\$2,300	\$1,310	\$8,500	\$2,739	\$2,850	\$625	\$2,839	\$2,450	\$2,850	\$ 32,213
Disturbing	2015	\$1,775	\$875	\$1,425	\$3,425	\$1,750	\$1,850	\$2,325	\$3,338	\$1,085	\$2,819	\$10,450	\$2,298	\$ 33,414
Permits	2016	\$3,200	\$2,575	\$1,700	\$1,950	\$2,250	\$2,200	\$4,020	\$875	\$28,074	\$2,000	\$1,450		\$ 50,294
Zoning	2014	\$1,000	\$250	\$1,800	\$1,100	\$14,200	\$2,400	\$1,050	\$19,900	\$1,400	\$1,350	\$950	\$1,700	\$ 47,100
Permits/	2015	\$1,200	\$1,000	\$1,650	\$2,600	\$1,500	\$1,850	\$1,850	\$2,400	\$1,650	\$1,050	\$900	\$850	\$ 18,500
Proffers	2016	\$1,150	\$1,250	\$1,800	\$2,450	\$1,650	\$2,700	\$1,150	\$1,150	\$1,900	\$800	\$1,600		\$ 17,600
	2014	\$ 12,285	\$ 4,130	\$ 14,241	\$ 15,001	\$ 27,318	\$ 29 <i>,</i> 850	\$ 10,702	\$ 35,598	\$ 10,105	\$ 15,790	\$ 13,140	\$ 16,118	\$ 204,278
TOTAL FEES	2015	\$ 9,706	\$ 10,226	\$ 16,786	\$ 22,062	\$ 16,758	\$ 20,328	\$ 19,106	\$ 24,632	\$ 13,146	\$ 12,427	\$ 21,731	\$ 12,722	\$ 199,631
TEES	2016	\$ 16,200	\$ 15,779	\$ 15,076	\$ 19,289	\$ 12,347	\$ 23,488	\$ 18,117	\$ 9,562	\$ 41,258	\$ 15,348	\$ 11,411	\$-	\$ 197,874



	CURR	ENT M	EETIN	G SCH	EDULE				
Sun	Mon	Tue	Wed	Thu	Fri	Sat	-		
						1	-	CURRENT WEDNESDAY	
2	3	4	5	6	7	8	_	MEETINGS	
9	10	11	12	13	14	15	MONTH	1 st - BOARD OF SUPERVISORS	
16	17	18	19	20	21	22	#1	2 nd - SCHOOL BOARD	
23	24	25	26	27	28	29	_		
30	31							3 rd - BOARD OF SUPERVISORS	
		1	2	3	4	5		4 th - PLANNING COMMISSION	
6	7	8	9	10		12			
13	14	15	16	17	PC Ac	is 19	MONTH # 2		
PC Pul	blic Hear	ring	23	24	25	26	#2	Applicant Submissions	
27	28	29	30						
				1	2	3			
4	5	6	7	8	BOS A	0	MONTH		
11	12	13	14	15		17	#3		
BOS Pu	iblic Hea	ring	21	22	23	24			
25	26	27	28	29	30	31			

What if we reverse the S Wednesday meetings?	chool Board	d and	l Plar	ning	Con	nmiss	sion	
CURRENT WEDNESDAY			POTEN	TIAL N	/IEETIN	IG SCH	EDULI	E
MEETINGS		Sun	Mon	Tue	Wed	Thu	Fri	Sat
1 st - BOARD OF SUPERVISORS								1
2 nd - SCHOOL BOARD		2	3	4	5	6	7	8
3 rd - BOARD OF SUPERVISORS	MONTH # 1	9	10	11	12	13	14	15
4 th - PLANNING COMMISSION	#1	16	17	18	19	20	21	22
		23 30	24 31	25	26	27	28	29
Applicant Submissions		30	51				BOS/F Ads	
				1	2	3	4	5
		PC Pu	blic Hea	ring	9	10	11	12
POTENTIAL WEDNESDAY	MONTH # 2	13	14	15	16	BOS	Public	Hearing
MEETINGS		20	21	22	23	24	25	26
1 st - BOARD OF SUPERVISORS		27	28	29	30			
2 nd - PLANNING COMMISSION						1	2	2
3 rd - BOARD OF SUPERVISORS		4	5	6	7	1	2	3 10
	MONTH	11	12	13	14	15	16	10
4 th - SCHOOL BOARD	# 3	18	19	20	21	22	23	24
		25	26	27	28	29	30	31
Applicant Submissions			1				1	
								3

		n to Ap Idverti	•	l: :	L2 We 4 Wee				mission uired A	•	•		7 Weel 2 Weel	
	CURR	ENT M	EETIN	G SCHI	DULE			POTENTIAL MEETING SCHEDULE						
Sun	Mon	Tue	Wed	Thu	Fri	Sat		Sun	Mon	Tue	Wed	Thu	Fri	Sat
						1								1
2	3	4	5	6	7	8		2	3	4	5	6	7	8
9	10	11	12	13	14	15	MONTH	9	10	11	12	13	14	15
16	17	18	19	20	21	22	#1	16	17	18	19	20	21	22
23	24	25	26	27	28	29		23	24	25	26	27	28	29
30	31							30	31				BOS/F	,
													Ads	
		1	2	3	4	5				1	2	3	4	5
6	7	8	9	10	PC Ac	12	молтн	PC P	ublic Hea	ring	9	10	11	12
13	14	15	16	17	-10	19	# 2	13	14	15	16	BOS	Public I	learing
PC Pul	blic Hea	ring	23	24	25	26		20	21	22	23	24	25	26
27	28	29	30					27	28	29	30			
				1	2	3			_			1	2	3
4	5	6	7	8	BOSA	ds 0	молтн	4	5	6	7	8	9	10
11	12	13	14	15	-10	7	# 3	11	12	13	14	15	16	17
BOS Pu	blic Hea		21	22	23	24		18	19	20	21	22	23	24
25	26	27	28	29	30	31		25	26	27	28	29	30	31
Ke	у во	S Meetings		Public ng Ads		g Comm. eting	PC Public Hearing Ads		School Boar Meeting		Applicant Submission		ombined Pu Hearing Ad	



DAY	DATE	DESCRIPTION	TIME/LOCATION	Su	м	т	w	Th	Γ
						A	or-2()17	
Wed	Apr 5	BOS Regular Meeting	4:00 pm; Circuit Court	Г				Γ	Γ
		BOS Public Hearing - Fiscal Year 2018 Budget	7:00 pm; Circuit Court	2	3	4	5	6	T
Wed	Apr 12	BOS Public Hearing - Calendar Year 2017 Tax Rate	7:00 pm; Circuit Court	9	10	11	12	13	-
Wed	Apr 19	BOS Regular Meeting	7:00 pm; Circuit Court	16	17	18	19	20	1
		Adopt FY18 Budget and CY17 Tax Rate (if not approved on April 12th)		23	24	25	26	27	
				30					
						Δ.	or-20	117	
 Wed	Apr 5	BOS Regular Meeting	4:00 pm; Circuit Court				1-20		T
	1	BOS Public Hearing - Fiscal Year 2018 Budget	7:00 pm; Circuit Court	2	3	4	5	6	t
		BOS Public Hearing - Calendar Year 2017 Tax Rate	7:00 pm; Circuit Court	9	10	11	12	13	ľ
Wed	Apr 12	BOS Meeting - Adopt FY18 Budget and CY17 Tax Rate	7:00 pm; Circuit Court	16	17	18	19	20	ŀ
Wed	Apr 19	BOS Regular Meeting	7:00 pm; Circuit Court	23	24	25	26	27	
		Adopt FY18 Budget and CY17 Tax Rate (if not approved on April 12th)		30					Γ



COUNTY OF FLUVANNA

"Responsive & Responsible Government"

STAFF REPORT

To: Fluvanna County Planning Commission	From: Brad Robinson
Case Number: SDP 16:16	District: Rivanna
Tax Map: Tax Map 9, Section A, Parcel 9	Date: December 12, 2016

General Information: This item is scheduled to be heard by the Planning Commission on Monday, December 12, 2016 at 7:00 p.m. in the Circuit Courtroom in the Courts Building.

- Applicant/Owner: Fluvanna Self Storage Corp
- **Representative:** Justin Shimp/Shimp Engineering
- **<u>Requested Action</u>**: Approval of a sketch plan request to construct two self-storage buildings with respect to 13.4 acres of Tax Map 9, Section A, Parcel 9. (Attachment A)
- *Location:* The affected property is located on the south side of Lake Monticello Road (State Route 618), approximately ½ mile west of the intersection of Lake Monticello Road and Ashlawn Boulevard (The Main Gate to Lake Monticello) (Attachment B)
- *Existing Zoning:* B-1, Business, General (conditional)
- *Existing Land Use:* Vacant/wooded
- Adjacent Land Uses: Adjacent properties are zoned B-C, R-4 and A-1
- *Comprehensive Plan:* Rivanna (Lake Monticello) Community Planning Area

Zoning History: This property was rezoned from A-1 to B-1 (conditional) on February 17, 2016 (ZMP 15:06).

A previous sketch plan (SDP 16:05) for this same property was reviewed and approved by the Planning Commission on May 25, 2016 by a vote of 5-0-0. This sketch plan requested approval to construct thirteen (13) self-storage buildings of various sizes for a total of 49,200 square feet. A variation from the sidewalk requirement of the B-1 district was also approved with this sketch plan request by a vote of 5-0-0.

Analysis:

The applicant is requesting sketch plan approval to construct two self-storage buildings for lease and totaling 11,000 square feet on property zoned B-1 and 13.4 acres in size. In accordance with Sec. 22-9-2.1 of the Fluvanna County Zoning Ordinance, self-storage facilities are permitted by right.

According to the submitted sketch plan, the applicant is proposing to construct one 200' x 25' storage building (5,000 sq. ft.) and one 200' x 30' storage building (6,000 sq. ft.) along with drive aisles for access. In accordance with Sec. 22-9-6 of the zoning ordinance, the sketch plan is in compliance with the minimum building setback requirement of 50' from adjoining agriculturally and residentially zoned parcels, and the 25' parking setback requirement.

There has been some indication from the applicant that the submitted sketch plan will be an extension or additional phase of the previously approved sketch plan. Staff notes there are some differences/discrepancies between the two proposals – most notably, the entrance to the property is shown in different locations. Additionally, the area to be developed on the current sketch plan appears to conflict with the area on the approved sketch plan. Both sketch plans together would result in a total of fifteen (15) storage buildings instead of thirteen buildings, and a total of 60,200 square feet. The Planning Commission may want to request more information from the applicant on these issues.

(Attachment C)

Exception to not construct a sidewalk:

Per Sec. 22-23-6(6) of the Zoning Ordinance, an exception to not install sidewalks along the parcel's road-frontage on Lake Monticello Road is needed from the Planning Commission. The applicant has requested that the previously approved exception request serve as the approval for this current submittal.

Parking/Roads

The site will be accessed from Lake Monticello Road (State Route 618) by way of a standard low volume commercial entrance. The approved sketch plan proposed the entrance along the eastern property line while the submitted sketch plan proposes the entrance towards the western property line.

No parking spaces are proposed with this project. The off-street parking regulations in Article 26 of the Zoning Ordinance do not list a requirement for self-storage facilities.

Landscaping/Screening

All landscaping should be in compliance with the Fluvanna County Zoning Ordinance. The property is currently wooded and undeveloped. The sketch plan proposes to remove trees only

around the portion of the property to be developed with the storage buildings and drive aisles. No parking area with five (5) spaces or more is proposed.

Outdoor Lighting

Approximate locations of any proposed outdoor lighting have not been shown on the sketch plan, but will be required on the final site plan in accordance with Sec. 22-23-6(Q). of the Zoning Ordinance. All outdoor lighting must be fully shielded and utilize full cut-off lighting fixtures per Sec. 22-25-5.

Stormwater Management

An erosion and sediment control plan would also be required for review and approval prior to the issuance of any land disturbing permit.

Technical Review Committee:

The following comments were generated from the November 10, 2016 Technical Review Committee meeting:

- 1. Planning Staff asked whether there would be any future phases of this project. The applicant stated there possibly would, up the hill towards the road.
- 2. Fire Chief was satisfied and had no comments.
- 3. Building Official had no comments.
- 4. Erosion and Sediment Control had no comments.
- 5. Health Dept. stated a proposed well is shown. Will this be an agricultural well only? If the well is connected to any of the buildings, a drainfield will be required or connection to public sewer.
- 6. VDOT: Official comments have not been received at the date of this report. VDOT did not express any objections or concerns with the proposed project at the TRC meeting.

Conclusion:

With the exception of providing for sidewalks as required by Sec. 22-23-6(6), the submitted sketch plan appears to meet the sketch plan requirements of Section 22-23-8. A of the Fluvanna County Zoning Ordinance. Prior to final approval, a site development plan that meets the requirements of Sections 23-26 of the Fluvanna County Zoning Ordinance must be submitted for staff review and approval. The Planning Commission may want to request more information from the applicant on discrepancies between the previously approved sketch plan and the current submittal.

Recommended Conditions:

- 1. Meeting all final site plan requirements which include, but are not limited to, providing parking, tree protection, and outdoor lighting plans;
- 2. Meeting all VDOT requirements;
- 3. Meet all required Erosion and Sedimentation Control regulations.

Suggested Motion:

I move to approve SDP 16:16, a sketch plan request to construct two self-storage buildings with respect to 13.4 acres of Tax Map 9, Section A, Parcel 9, subject to the conditions listed in the staff report.

Attachments:

- A Application
- B Aerial Vicinity Map
- C Site sketch plan
- D SDP 16:05 staff report and sketch plan
- E Email correspondence

Copy:

<u>Applicant/Owner</u>: Fluvanna Self Storage, 21 Burns Plaza, Palmyra, VA 22963- via email to <u>Carlos@StoreFSS.com</u> <u>Representative</u>: Shimp Engineering, 201 E Main St Suite M, Charlottesville, VA 22902, via email to Justin Shimp <u>Justin@Shimp-Engineering.com</u> File

Attachment A



COMMONWEALTH OF VIRGINIA COUNTY OF FLUVANNA Site Development Application

Owner of Record: Flu	vanna Self Storage	Applicant of Record:	Same as Owner
E911 Address: 21 Burns	Plaza Palmyra, VA 22963	E911 Address:	
Phone: 434-906-3552	Fax:	Phone:	Fax:
Email: Carlos@StoreFS	S.com	Email:	
Representative: Shin	p Engineering PC - Justin Shimp	Note: If applicant is any	one other than the owner of record,
E911 Address: 201 E Mai	n St Suite M Charlottesville VA 229	02 as the authorized agent	the owner designating the applican for all matters concerning the reques
Phone: 434-227-5140	Fax.		al Forestal District? (No (Yes
Email: Justin@Shimp-I	ngineering.com	If Yes, what district:	arrorestar District? (• No (`Yes
Tax Map and Parcel(s):	Tax Map 9(A) Parcel 9 De	ed Book Reference:	957/853
Acreage: 13.4	Zoning: B-1 Business De	ed Restrictions? @ No	(Yes (Attach copy)
Location: South side of	Lake Monticello Road (SR 618), 1,0		
· · · · · · · · · · · · · · · · · · ·			nve
	vacant wooded lot		
Proposed Structure:	two (2) self-storage buildings, site	entrance, and travelways	
Dimensions of Building:	11,000 SF	Lighting Stan	dards on Site: 🔿 No 🕥 Yes
# of Employees:	ione #o	f Parking Spaces: none	
Noise Limitations:	one		
I declare that the statemer knowledge and belief. I ac application. CARLOS BC Applicant Name (Please Pr	ts made and information given on the ree to conform fully to all terms of an DRN S	ny certificate or permit whice	th may be issued on account of this
Applicant Name (Please Pr		Applicant Signatur	e and Date
	OFFICE U		
Date Received:			SDP <u>//a:0//a</u>
Election District:	Planning Area:	Number of Lots	
Sketch Plan: \$150.00	Total Fees Due at 1	and the second	
JNGICH FIGH \$130.00	Minor Plan: \$550.		ajor Plan: \$1,100.00
Health Department Subdivisi	Additional Fees Due on Review: \$250.00 + \$25.00 pe	and the second sec	- P
Street Sign Installation:	\$200.00 Per Intersed		m Review \$50.00
Amendment of Plan	\$150.00	LUON	
Outdoor Lighting Plan Review	/* \$ 50.00	······································	
Landscape Plan Review*	\$ 50.00		
Tree Protection Plan Review*	\$ 50.00		
	* If not part of a S	ita Dian Baulaur	
	I HOLDAR OF A S	NUE MAR KEVIEW	

Fluvanna County Department of Planning & Community Development * Box 540 * Palmyra, VA 22963 * (434)591-1910 * FR (2012) TVEC

NOV 0 1 2016 Fluvanna County

Attachment A



COMMONWEALTH OF VIRGINIA

Major Site Development Plan - Sketch Plan Checklist

Developed from the Zoning Ordinance April 1, 2006

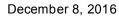
This checklist must be completed and submitted with the completed application. Any applications submitted without the completed checklist will be promptly returned to the applicant.


Project Name: Fluvannu Self Storage	COUNTY STAFF ONLY
Tax Map(s) and Parcel Number(s): <u>TMP 9-A-9</u>	Staff: Date Received:
Individual and Firm Completing Checklist: Chris Norvelle - Shimp Engineering	
Signature of Person Completing Checklist:	
Date: 11/01/16	Additional Notes:
 Administration: 20 11" x17" and 3 full-size folded clearly legible blue or black line copies [22-23-8.1] After review by technical Review Committee, revisions may be required. If such revisions are required, 20 11"x17" and 3 full-size clearly legible blue or black line copies of the site plan will be required by the revision deadline indicated by staff (see attached permitting schedule) [22-23-8.A.2] Site Development Plan Application Fee (See attached fee schedule) [22-23-8.3] The sketch plan will convey the general concept of the proposed site development and shall only include the following: A general analysis of the site, showing existing slopes, drainageways, tree stands, site features and amenities to be preserved, conservation areas, historic features, & the like [22-23-8.A.5.a] Approximate location and size of the buildings [22-23-8.A.5.b] General points of access [22-23-8.A.5.c] Any exterior lighting [22-23-8.A.5.e] 	Received
	NOV 0 1 2016
	Fluvanna Coun

SDP 16:16 Aerial Map

Attachment B







Source: Esri, DigitalGlobe, GeoEye, Earthstar Geographics, CNES/Airbus DS, USDA, USGS, AeroGRID, IGN, and the GIS User Community

EXIST	NEW	DESCRIPTION
·:**.	× 12° TC	TOP OF CURB ELEVATION
0.0	× 12 ⁴	SPOT ELEVATION
10.00	× 12 ⁸ T₩	TOP OF WALL ELEVATION
10.44	* 12 ⁶ BW	BOTTOM OF WALL ELEVATION
0		BENCHMARK
(THE 10" (0-CT2000		- STORM SEWER
<u> </u>	RD	- ROOF DRAIN
	·	SEWER LINE
······ \$*2 ·····	\$"w	- WATER LINE
		- GAS LINE
	OHE	- OVERHEAD ELECTRIC WIRE
		- UNDERGROUND ELECTRIC
: 7	OHT	- OVERHEAD TELEPHONE LINE
	UCT	UNDERGROUND TELEPHONE LINE
F 3	(F)	DRAIN INLET (DI)
0	0	STORM/SANITARY MANHOLE
		PLUG
	e ^{w.}	WATER VALVE & BOX
-	а 4	
	250 MM	FIRE HYDRANT WATER METER
14 m 100		LIGHT POLE
-#-	+	UTILITY POLE
		PROPERTY LINE
		ADJACENT PROPERTY LINE
		VACATED PROPERTY LINE
	-0	BUILDING SETBACK
		PARKING SETBACK
Million is internation		SANITARY EASEMENT
		GRADING EASEMENT
	-	DRAINAGE EASEMENT
		UTILITY EASEMENT
		WATER EASEMENT
		ACCESS EASEMENT
		STORM DRAINAGE EASEMENT
~~~~~	~~~~~	TREE LINE
	<u> </u>	FENCE
		STREAM
anna i Tanan		INTERVAL CONTOUR
	00	INDEX CONTOUR
(9-2	CG-2	STANDARO 6" CURB
C3-0	CG-5	COMBINATION 6" CURB & GUTTER
Presente Car		
ψ -		CONCRETE PAVEMENT / SIDEWALK
CO PE	55555	RIPRAP
		ASPHALT
	[· · · · ·	GRASS
	NAMES AND ADDRESS OF	EC-2 MATTING
	00000000	
·····		EC-3 MATTING WEITLAND
		WETLAND

- X.

4

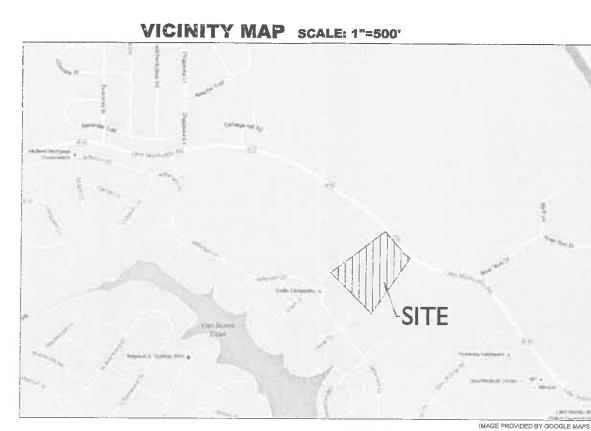
2

#### (10) PARKING COUNT COLUMN T CROSSWALK 19/1111 '///////. HANDICAP ACCESSIBLE AISLE 11 CG-12 Ĉ. Ġ. HANDICAP PARKING

NOTE

1. THE SIZE OF THE SYMBOLS MAY VARY FROM WHAT IS SHOWN

# SKETCH PLAN FOR FLUVANNA SELF STORAGE TAX MAP 9 SECTION A PARCEL 9 FLUVANNA COUNTY, VIRGINIA



LDD.	RO\	7 A L I	<b>e.</b>	
	N.V.1			

Department of Planning and Zonin Virginia Department of Health Date

1

Virginia Department of Transportation Date SHEET INDEX

- SHEET CI COVER SHEET SHEET C2 - EXISTING CONDITIONS # DEMOLITION PLAN SHEET C3 - SITE, GRADING, & UTILITY PLAN
- SHEET C4 LANDSCAPING PLAN SHEET C5 - SITE & UTILITY DETAILS

All street and parking signs shall conform with the MJTCD Guidelines. No sign shall be eracted, altered, refaced or relacated unless a sign permit has been approved by the Fluvance County Zoning Administrator. Contractor shall provide stop signs as shown on plan.

LIGHTING

### WATER & SANITARY SERVICES

### ELECTRIC / TELEPHONE / CABLE TV

Required Parking: None Provided Parking: None

### **GENERAL NOTES**

- CHERKALL MULTICAS FRANCE AND AND DATA SHOWN OR INDICATED WITH RESPECT TO THE EXISTING UNDERGROUND UTILITIES AT OR CONTIGUOUS TO THE SITE ARE BASED ON INFORMATION AND DATA SHOWN OR INDICATED WITH RESPECT TO THE EXISTING UNDERGROUND UTILITIES AT OR CONTIGUOUS TO THE SITE ARE BASED ON INFORMATION AND DATA FURNISHED TO THE OWNER AND EXISTING ON COMPLETIESS OF SUCH INFORMATION OR DATA. THE CONTRACTOR SHALL HAVE FULL RESPONSIBILITY FOR CONFIRMING THE ACCURACY OR COMPLETIESS OF SUCH INFORMATION OR DATA. THE CONTRACTOR SHALL HAVE FULL RESPONSIBILITY FOR CONFIRMING THE ACCURACY OF COMPLETIESS OF SUCH INFORMATION OR DATA. THE CONTRACTOR SHALL HAVE FULL RESPONSIBILITY FOR CONFIRMING THE ACCURACY OF COMPLETIESS OF SUCH INFORMATION OR DATA. THE CONTRACTOR SHALL HAVE FULL RESPONSIBILITY FOR CONFIRMING THE ACCURACY OF THE DATA, FOR LOCATING ALL UNDERGROUND UTILITES, FOR CONTRACTOR SHALL HAVE FULL RESPONSIBILITY FOR CONFIRMING THE ACCURACY OF THE DATA, FOR LOCATING ALL UNDERGROUND UTILITES, FOR CONTRACTOR SHALL AND FOR STALL CONTACT THE ADDITIONAL COST TO THE DAVER. THE CONTRACTOR SHALL CONTACT THE SUTHING FROM THE WORK ALL OF THESE CONTRACTOR SHALL BE WET AT NO ADDITIONAL COST TO THE OWNER THE CONTRACTOR SHALL CONTRACT THESE OF AND AN AT 1-600-552-700 PROR TO THE START OF WORK 2. WHEN WORKING ADJACENT TO EXISTING STRUCTURES, POLICE, FICI, THE CONTRACTOR SHALL BE WETHOD'S EXPENSE. 3. THE CONTRACTOR SHALL BE RESPONSIBLE FOR PROTECTING ALL EXISTING STRE STRUCTURES FROM DAMAGE AND CORRINNATING WORK SO THAT THE OWNER CAN MAKE NECESSARY ARRANGEMENTS TO MODIFY/PROTECT EMSTING STRE STRUCTURES FROM DAMAGES. FOR THE ON NOTING WORK SO THAT THE CONTRACTOR SHALL BE RESPONSIBLE FOR DISTING THE CONTRACTOR SHALL BE RESPONSIBLE FOR NOTION PROTECTING ALL UNDERS, ADJACES TRUCTURES FROM DAMAGES. THE CONTRACTOR SHALL AND RESPONSIBLE FOR DISTING TO COMPLEXA AND CONSENSION AND CONSENNATION PRORE TO THE START OF CONSTRUCTOR SHALL BE RESPONSIBLE FOR NOTION PRORE TO THE SAME AND PROTECT SHALL DETAILS FOR NOTION PRORE TO ADDITION PROVENT AND CONSERS WH

- ENGINEER. ENGINEER. 7. CONTRACTOR SHALL SUBWIT FOR THE APPROVAL OF THE OWNER SUBWITTALS OF ALL SPECIFIED MATERIALS USTED IN THE PLANS, TO INCLUDE SHOP DRAWINGS, MANUFACTURER'S SPECIFICATIONS AND LABORATORY REPORTS. THE OWNER'S APPROVAL OF SUBWITTALS WILL BE GENERAL AND WILL NOT RELIEVE THE THE CONTRACTOR FROM THE RESPONSIBILITY OF ADHERENCE TO THE CONTRACT AND FOR ANY ERROR THAT MAY EXIST.

ZONING

B-1 Business

TM 9 Section A Parcel 9 DE 496-641

iron and Cap on South Side of Water St. Elevation = 454.50 Datum: NAVD88

### **SOURCE OF BOUNDARY & TOPO**

SETBACKS Parking Setback: 25' Building Setback: 50'

**EXISTING USE** Vacont Lot

2 Self Storage Units For Lease 11,000 SF Total Storage Space

# LAND USE SCHEDULE

<u>PROPOSED</u> Building Povement <u>Gravel</u> Impervious Oper space

1.43 acres of total land disturbance is proposed with this plan SIGNS

# Attachment C

#### **OWNER / DEVELOPER**

Fiuvanna Self Storage Corporation 21 Burns Plaza Polmyra, VA 22963

#### LEGAL REFERENCE

#### BENCHMARK

Boundary and topographic information from a current field survey on 02/11/16 by: Stanley Land Surveys, PLC. 106 Crafton Plaze #E Palmyro, VA 22963

#### **BUILDING HEIGHT**

Building Structures Have a Maximum Height of 35' Proposed Structures Have a Height of 11'

#### **PROPOSED USE**

EXISTING Area % Open space 560,530 SF 100.0% Tota:= 560,530 SF (12.87 Ac.)

	Areq	%
	11,000 SF	1.9%
	2,634 SF	0.5%
	19,615 SF	3.5%
dred	33,249 SF	5.9%
8	527,281 SF	94.1%
	560,530 SF	(12.87 Ac.)

### LAND DISTURBANCE

Wall mount fixtures are shown on the site pion (sheet C3)

### FLOOD ZONE

According to the FEMA Flood Insurance Rate Map, effective date May 16, 2008 (Cammunity Panel 51065000620), this property does not lie within a Zone A 100-year flood plain.

Water service to be provided by a proposed private well. No sanitary drainfield is proposed

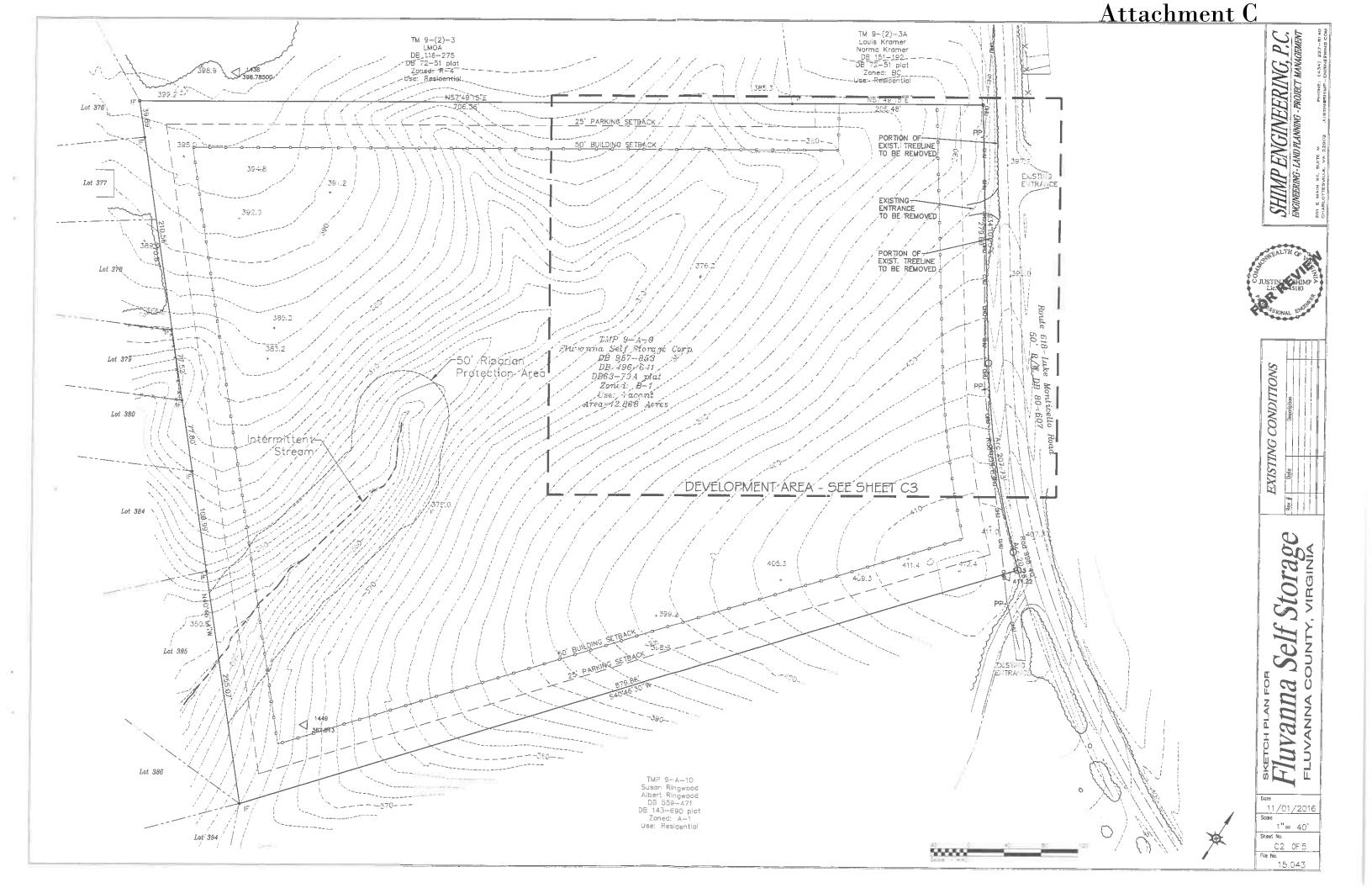
All new service lines for electricity, telephone and cable TV are to be installed underground in the specified utility conduits. Care is to be taken to assure their location does not conflict with any other aspects of the proposed site plan.

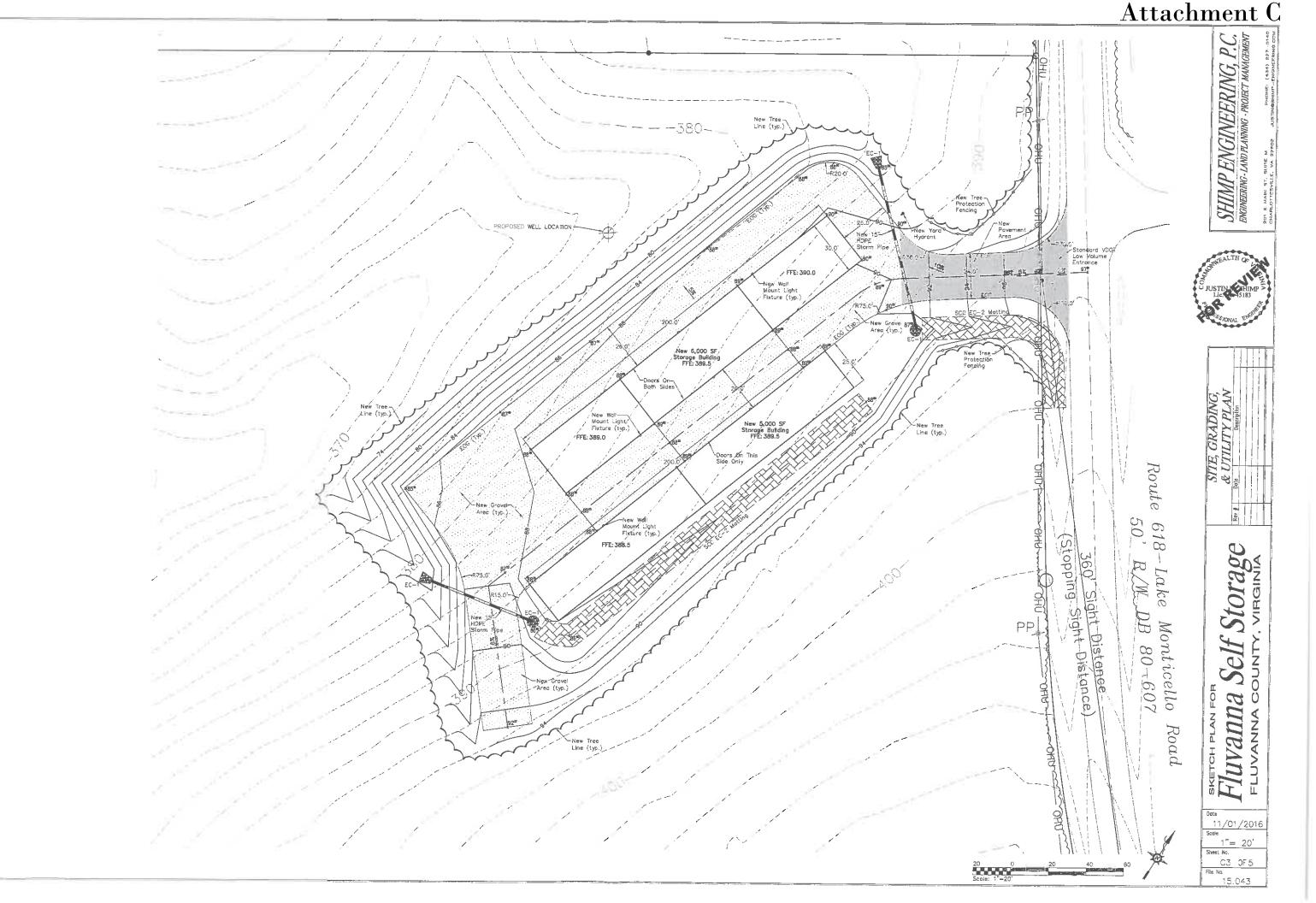
#### PARKING SCHEDULE

### **ITE TRIP GENERATION**

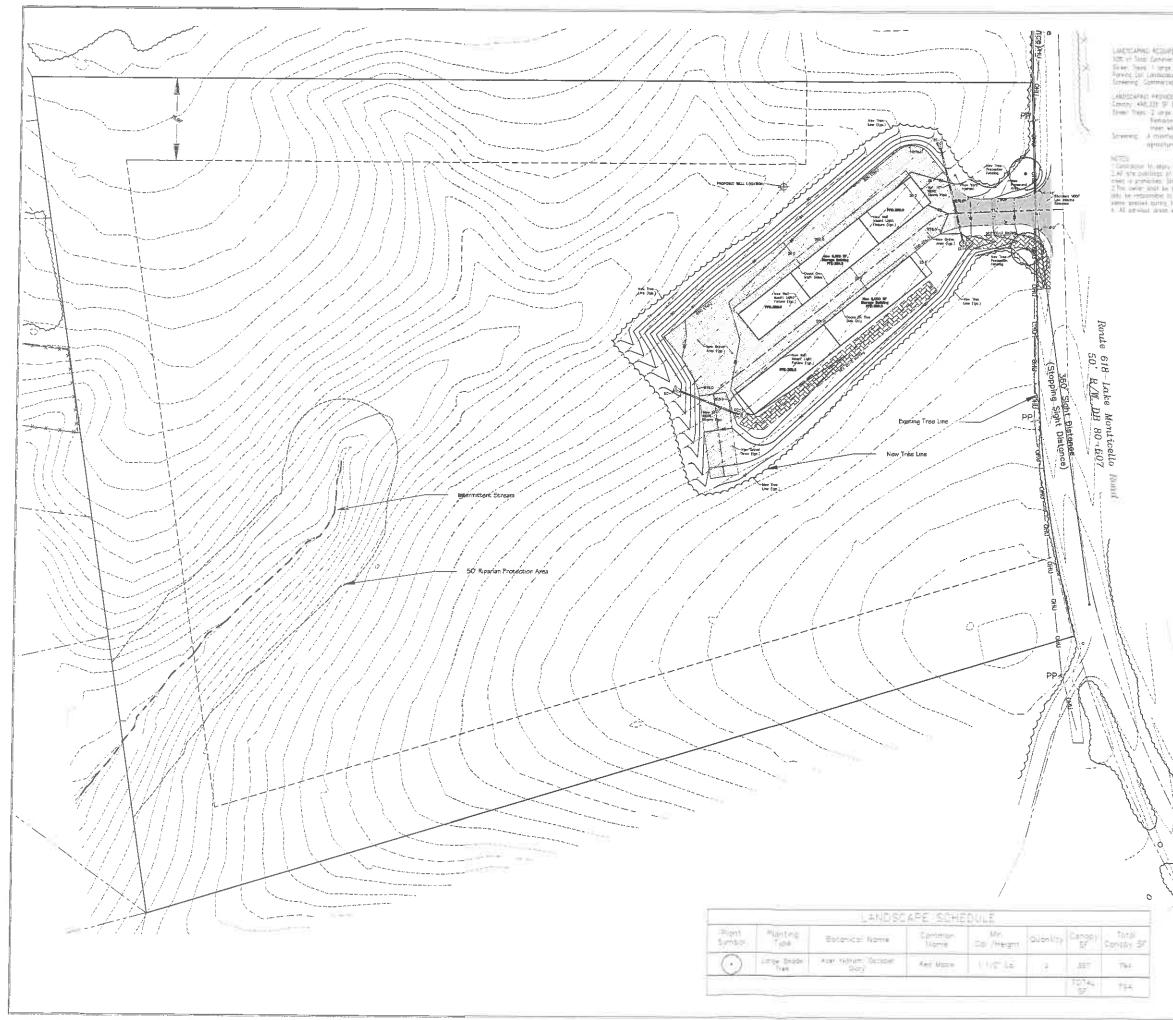
Per ITE Trip Generation Monuca, 9th Edition. Trip generation code 151, the expected doily trip generation is 27 trips per doy







.



ы

.

# Attachment C

_

- (adjusted without without the second second
- CARTEGRARD REPORT: Contry, 440,215 (S. Linking, * 1.8), threads = 747,425, (S. + 164, M. Ann. Damps = 746,225 (S. Linking) Units, 7 and Academic transmission provided where activity that while (M. & the implicit formula gravity and Fernations, 7 and Academic transmission provided where activity threads and and the implicit formula transmission form via versal. Sciences, 3 monitors in 76, (Faculty, Academic transmission provided and activity) for according and operative library distribution for transmission (T. 44 and each on each).
- Notice Consistent IV, daps, much perform stavily of propose mean period black. UN type contains all least and analysis that the staves is reach and an internation of multi-site period of the contains provide the lange much starts and analysis and any start is instant. We aread reach of the land The owner built is internative to the period open and manually much of the basis (the owner of the time per-tains of provide the lange much starts and an analysis of the basis (the basis of the time period of the land of the owner basis of the starts of the basis of the basis (the basis (the basis of the start of the start provide the time basis of the basis of the basis (the basis (the basis (the basis of the start) of the start period basis (the basis of the basis).



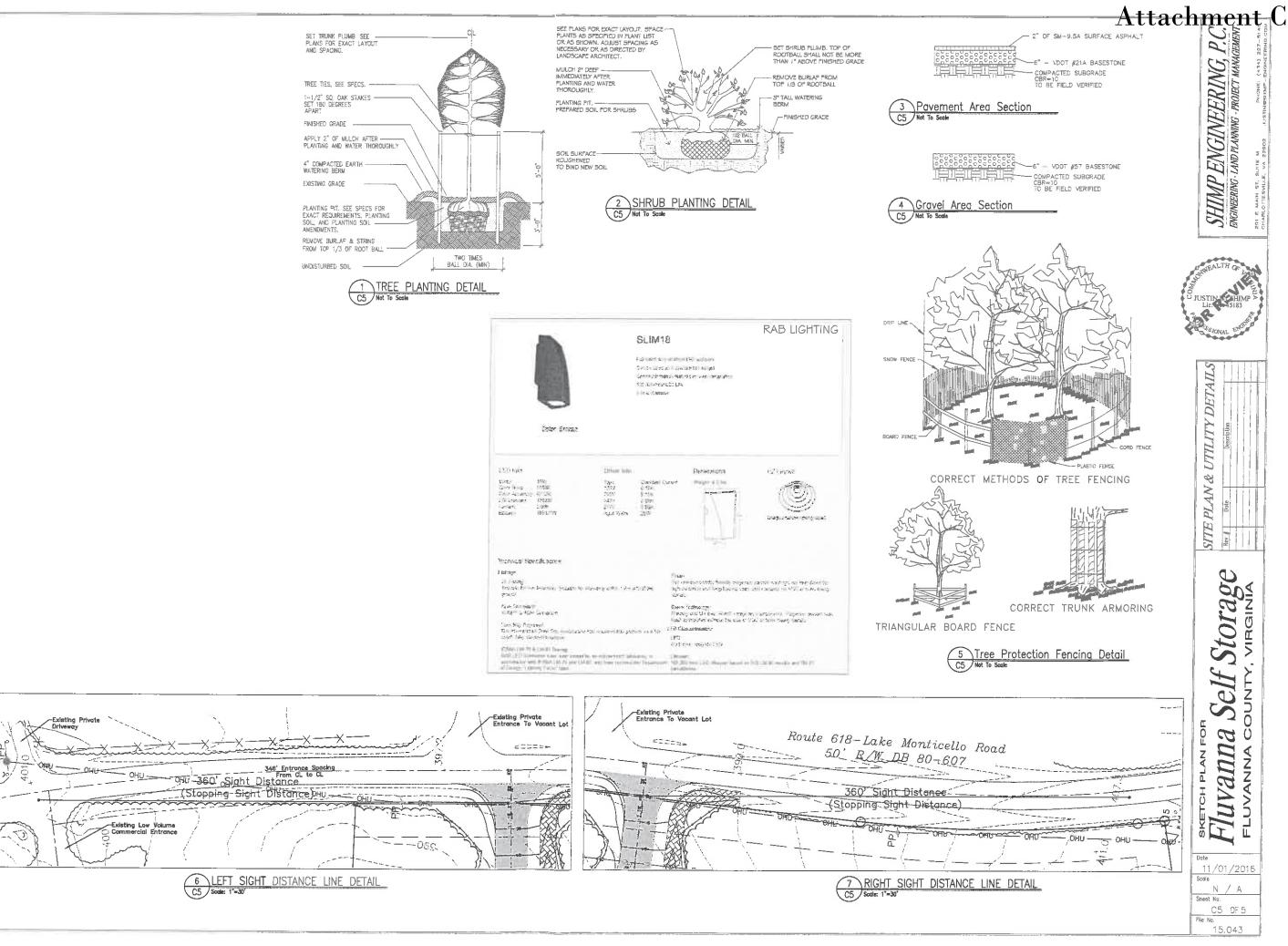
11/01/20:8

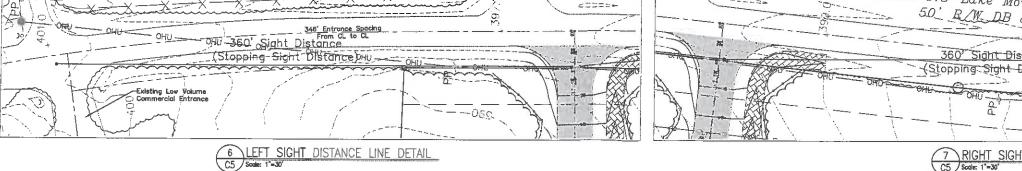
122 401

CALLOR 5 15:045

[ccost)

Start Its





4

÷

# Attachment D



# **COUNTY OF FLUVANNA**

"Responsive & Responsible Government"

P.O. Box 540 Palmyra, VA 22963 (434) 591-1910 FAX (434) 591-1911 www.co.fluvanna.va.us

# **STAFF REPORT**

To: Fluvanna County Planning Commission Case Number: SDP 16:05 Tax Map: Tax Map 9, Section A, Parcel 9		From: James Newman District: Palmyra Date: May 25, 2016	
<u>General Information</u> :	Request for sketch plan approval to construct a series of self- storage buildings of various dimensions, built in two phases, with additional phased development for commercial use, with respect to 12.86 acres of Tax Map 9, Section A, Parcel 9.		
<u>Owner:</u>	Fluvanna Self Storage Corporation		
<u>Applicant/Representative</u> :	Applicant is Carlos Burns, Representative is Kelly Strickland		
<u>Requested Action</u> :	Approval of a sketch plan for a three phase project to construct storage facilities and commercial space, in regard to 12.86 acres of Tax Map 9, Section A, Parcel 9 (Attachment A)		
Location:	The subject property is located on the south side of Lake Monticello Road (State Route 618), roughly 3,000 feet west of the intersection of Lake Monticello Road and Ashlawn Boulevard.		
Existing Zoning:	B-1, Business, General		
Existing Land Use:	Forest		
<u>Adjacent Land Uses</u> :	Adjacent properties are zoned A-1, BC, and R4		
<u>Comprehensive Plan</u> :	Rivanna Community Planning Area		
Zoning History:	ZMP 15:06 The Gardner Trust, rezoning from A1 to B1. This was approved 3-0-1 by the Planning Commission on January 27, 2015, and the Board of Supervisors 5-0-0 on February 17, 2016.		

## Analysis:

The applicant is requesting sketch plan approval of a site development plan of B-1 property, approximately 12.86 acres in size. According to the submitted plan, the applicant is proposing to construct in three phases. The first two phases will be for storage buildings of various dimensions, while the third phase will be for commercial development along Lake Monticello Road (State Route 618).

In Phase I, construction will commence on 13 storage facility buildings approximately 30ft wide, 10ft high, and 200ft long (these are maximum length/width/height figures. Actual dimensions are listed on the sketch plan).

In the future, Phase II would include more development of storage facility buildings. All development must meet code requirements.

In the future, Phase III would include commercial development fronting on Lake Monticello Road (State Route 618). All development must meet code requirements.

An adjacent parcel is zoned A-1, which requires the proposed buildings to be setback a minimum of fifty (50) feet from the property line. According to the sketch plan, this requirement has been met.

(Attachment C)

## Parking/Roads

Applicant does not have any designated parking. There will be no office on site and therefore no need for employee or visitor parking. Any storage facility users will be on site temporarily for loading/unloading.

The applicant is also requesting a variance from sidewalks requirements. That sidewalk requirement be waived, per code section 22-23-6.6.A, which states:

"In the B-1, B-C, I-1, and I-2 zoning districts, sidewalks that comply with the most recent VDOT specifications shall be required on both sides of all roadways, public and private.

(A) A variation to the sidewalk regulations may be granted by the Planning Commission for projects where:

1) The Virginia Department of Transportation prohibits the construction of sidewalks;

2) The physical conditions on the lot or adjoining lots, including but not limited to, existing structure and parking areas, existing utility easements, environmental features, or the size and shape of the lot, make it impossible or unfeasible to provide the required sidewalks;

3) The application of the aforementioned requirements would not further the goals of the Comprehensive Plan or otherwise serve the greater public's health, safety, and welfare."-Code page 463.

(Attachment D)

# Landscaping/Screening

All landscaping must be in compliance with the Fluvanna County Zoning Ordinance.

### Signage & Outdoor Lighting

Traffic circulation must be controlled by appropriate signage at the entrance/exit points into the site. Approximate locations of any proposed outdoor lighting must be shown, and a lighting plan will be required as part of the final site plan approval. This plan must show that any proposed outdoor lighting is fully shielded and uses full cut-off lighting fixtures.

### Stormwater Management

As part of the final site development plan process, an erosion and sediment control plan will be required for review and approval.

### Septic and Water Usage

There are restroom facilities planned for the site, so no septic system has been installed. There is a proposed well on site to allow for water for cleaning the buildings. When water and sewer hook ups are required for Phase III, the applicant proposes to connect to Aqua Virginia water and sewer systems.

## Technical Review Committee: March 10, 2016 (Attachment E)

The following comment came from the Technical Review Committee meeting on March 10, 2016:

- 1. Department of Forestry had no comment.
- 2. Environmental Health Department wrote that "A proposed well site was shown on the site sketch plan but I did not see a designated septic area. If they plan not to connect to public water and sewer, they must employ a private AOSE to do the necessary field evaluation and submit a permit with appropriate application to the Fluvanna Health Dept. for approval." (via email to James Newman, 4/8/16 from Charles Miller). Applicant responded that there would be no septic on site for Phase 1 or 2 of the project, and that the proposed well is just for cleaning buildings. Phase 3 expansion would result in connections to Aqua's water and sewer systems to service commercial uses.
- 3. Planning wanted to know the dimensions of the structures: was told maximum will be 30ft long, 10ft high, and 200ft long. Planning Department was told that there would be no parking spaces on site and that users of the site are not meant to park, merely to load/unload. Planning Department was informed that the applicant requests a variance from sidewalks. Applicant was told that a request in writing is necessary.
- 4. Erosion and Sediment Control Inspector noted that the proposed storm water retention basin was poorly situated as stormwater facilities are not permitted in live streams. Basins parallel to stream would be acceptable. There was discussion on moving the entrance road from the west side of the property to the east side

# Attachment D

5. VDOT has reviewed the sketch plan for the proposed Fluvanna Self Storage. The storage units are not dimensioned, please provide the combined total square feet of all storage units at full build out. Also, provide the dimensions of the proposed entrance width and entrance radii. If a gate is installed to control access to the site, make sure that it is set back far enough from the Rte. 618 that vehicles entering the site do not block traffic on the state road. The 360 ft. of Stopping Sight Distance shown on the plan is adequate for a Low Volume Commercial Entrance (maximum 50 vehicles per day) based on a posted speed limit of 45 mph. It appears that the sight line to the west may require a sight distance easement from the adjoining property. If an sight easement is required, in addition to the sight triangle, designate the entire area 5 ft. beyond and parallel to the sight triangle as part of the sight easement. Make sure that any signs, landscaping, etc. along Rte. 618 does obstruct or impair the required 360 ft. of Stopping Sight Distance for a Low Volume Entrance. If traffic volumes are to exceed 50 vehicles per day at this site, a Commercial Entrance is required with a minimum of 500 ft. of Intersection Sight Distance.

# **Conclusion:**

The submitted sketch plan appears to meet the sketch plan requirements of Section 22-23-8.A of the Fluvanna County Zoning Ordinance. Prior to final approval, a site development plan that meets the requirements of Sections 22-23, 24, 25 and 26 of the Fluvanna County Zoning Ordinance must be submitted for staff review and approval.

The applicants desire to obtain a variance from sidewalk requirements

## **Recommended Conditions:**

- 1. All phases of development must meet final site plan requirements which include, but are not limited to, providing parking (excepting Phases I and II, provided no permanent parking occurs within these Phases), landscaping, tree protection, and outdoor lighting plans;
- 2. Meeting all applicable building codes, and erosion and sedimentation control requirements;
- 3. Meeting all VDOT requirements.

## **Suggested Motions:**

I move to approve//deny/defer SDP 16:05, a sketch plan for a three phase project to construct storage facilities and commercial space, in regard to 12.86 acres of Tax Map 9, Section A, Parcel 9, subject to the three (3) conditions listed in the staff report.

# Attachment D

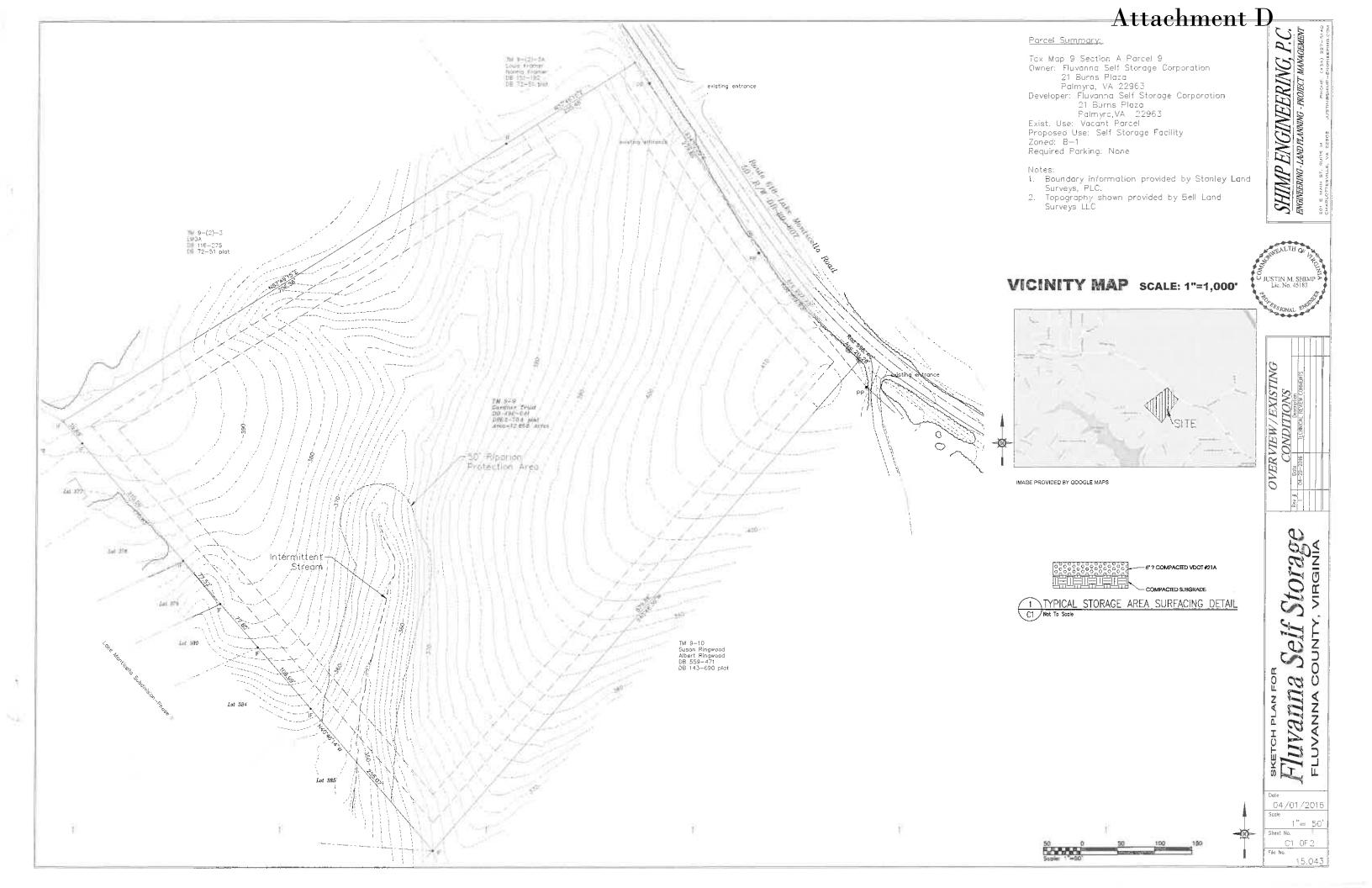
I move to approve/deny/defer a sidewalk waiver to SDP 16:05, a sketch plan for a three phase project to construct storage facilities and commercial space, in regard to 12.86 acres of Tax Map 9, Section A, Parcel 9, pursuant to County Code Section 22-23-6.6.A

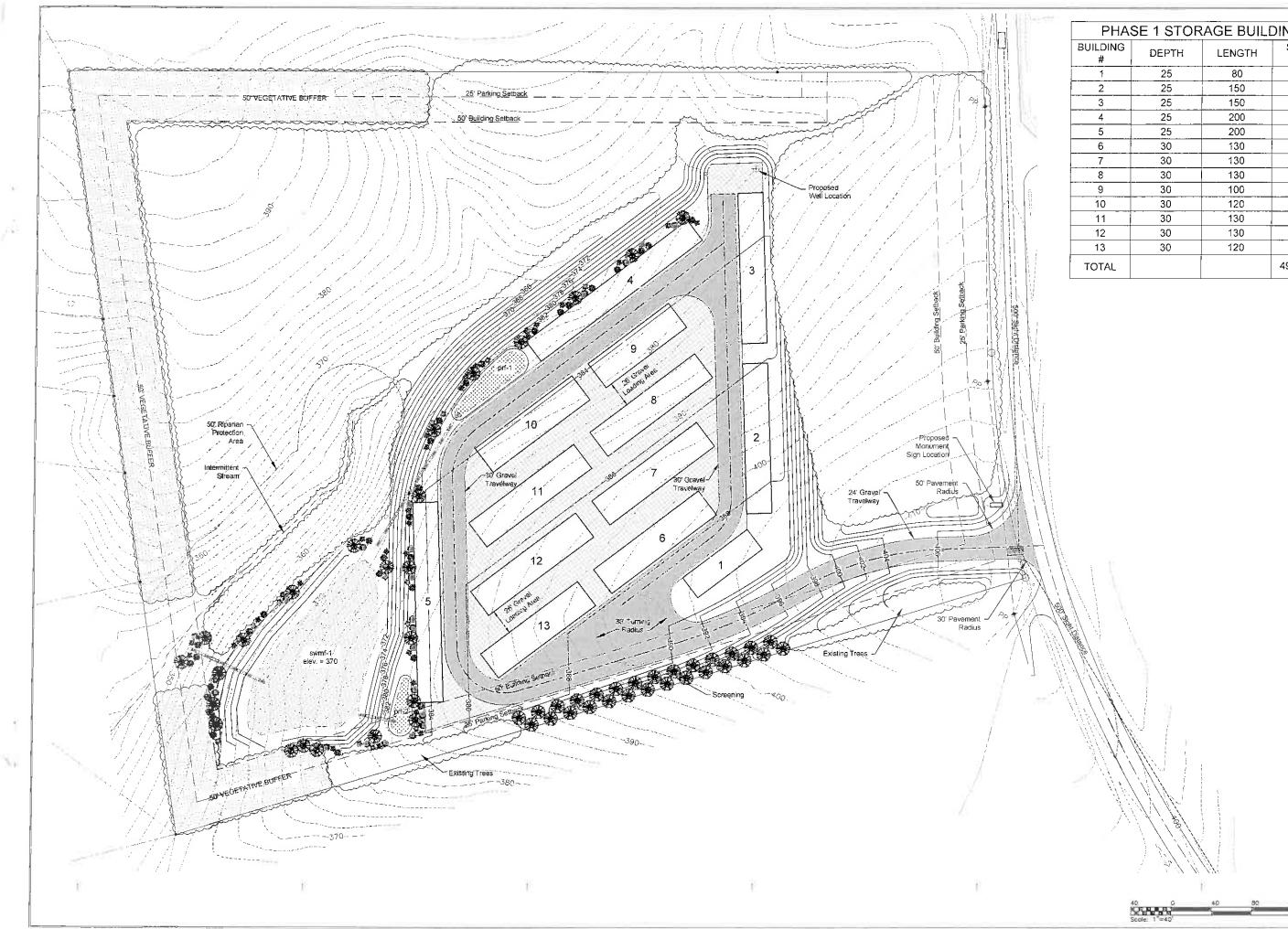
### Attachments:

- A Application
- B Aerial Vicinity Map
- C Sketch Site Plan
- D Sidewalk waiver request
- E TRC Comment Letter

Copy:

Owner of record: Carlos Burns at <u>carlos@storefss.com</u> Applicant of Record: Kelly Strickland at <u>Kelly@shimp-engineering.com</u> File





143

	130 130 120
Dote OLIVICAL THORE SHILL STORE SHILL STORE SHILL STORE SHILL STORE SHILL STORE SHILL STORE STOLE STORE SHILL STORE STOLE STORE STOLE STORE STOLE STOL	3600
Dote 04/01/2011 Sheet No. C2 OF 2 Fie No.	COMP.
	USTALTH QC JUSTAL SHIMP LIN 0. 45183

PHA	PHASE 1 STORAGE BUILDINGS				
LDING #	DEPTH	LENGTH	SQUARE FEET		
1	25	80	2000		
2	25	150	3750		
3	25	150	3750		
4	25	200	5000		
5	25	200	5000		
6	30	130	3900		
7	30	130	3900		
8	30	130	3900		
9	30	100	3000		
10	30	120	3600		
11	30	130	3900		
12	30	130	3900		
13	30	120	3600		
DTAL			49,200 sq ft		

### Attachment E

From:	<u>carlos</u>
To:	Brad Robinson
Subject:	RE: FW: Fluvanna Self Storage site plans
Date:	Thursday, December 08, 2016 11:36:02 AM

#### Brad,

After speaking with you and Justin I believe I need to clarify my previous email. I don't wish to completely withdraw STP 16:05 and replace it with STP 16:16. I want to only withdraw the detailed plans we were working with Roger on. At a later date we may still build on the rear area, but for now we have decided to build Self storage space on the front of the property and someday build the retail on the property we recently purchased . Submission STP 16:16 is an additional sketch plan for the near term use of the front of the property . We want to maintain all of the approvals associated with STP 16:05. Please let me know if you have any questions

Thanks Carlos

Sent from my Verizon, Samsung Galaxy smartphone

------ Original message ------From: Brad Robinson <brobinson@fluvannacounty.org> Date: 12/7/16 12:43 PM (GMT-05:00) To: Carlos Burns <carlos@storefss.com>, Carlos P Burns <carlospburns@gmail.com> Subject: FW: Fluvanna Self Storage site plans

#### Brad Robinson, CZA, Senior Planner

Fluvanna County Planning Department

From: Carlos Burns [mailto:carlos@storefss.com]
Sent: Thursday, November 03, 2016 10:29 AM
To: Brad Robinson; Jason Stewart; Justin Shimp, P.E.; Carlos P Burns
Subject: Re: Fluvanna Self Storage site plans

Brad,

Given recent events, we have decided to go a different direction on our property map number 9 A 9. Please withdraw our previous site plan STP 16:05 and replace it

# Attachment E

with STP 16:16. Please let me know if you have any questions.

Thanks,

Carlos

On 11/2/2016 3:16 PM, Brad Robinson wrote:

Good afternoon Mr. Shimp:

I called and left a voicemail with you earlier this afternoon – feel free to respond back by phone or email.

Yesterday November 1st we received a site plan submittal for Fluvanna Self Storage and it has been assigned project number SDP 16:16.

Earlier this year the Planning Commission reviewed and approved a sketch plan for this same property (see attached). The next step in the process after this occurred was to file a final site plan which had not been submitted yet.

Is there any background information on why this project has been submitted as a new project? What is the intention for the existing approved sketch plan?

I would appreciate a response ASAP being that the TRC meeting is scheduled for next Thursday, November 8th.

Sincerely,

Brad Robinson, CZA, Senior Planner

Fluvanna County Planning Department

# Attachment E

132 Main Street

P.O. Box 540

Palmyra, VA 22963

Ph: (434) 591-1910 ext 1061

brobinson@fluvannacounty.org

--

Carlos A Burns

### ?

21 Burns Plaza Palmyra , VA 22963 434-589-1321 (Office) 434-906-3552 (Cell) carlos@StoreFSS.com



### **COUNTY OF FLUVANNA**

"Responsive & Responsible Government"

#### **STAFF REPORT**

To: Fluvanna County Planning Commission	From: Brad Robinson
Case Number: SDP 16:17	District: Palmyra
Tax Map: Tax Map 8, Section A, Parcel A14A	<b>Date:</b> December 12, 2016

*General Information:* This item is scheduled to be heard by the Planning Commission on Monday, December 12, 2016 at 7:00 p.m. in the Circuit Courtroom in the Courts Building.

- Applicant/Owner: Steven L. & Codie C. Peters
- **Representative:** Justin Shimp/Shimp Engineering
- **<u>Requested Action</u>**: Approval of a sketch plan request to construct a 32,500 square foot shopping center on a 21.5-acre portion of Tax Map 8, Section A, Parcel A14A. (Attachment A)
- *Location:* The affected property is located on the north side of the intersection of Thomas Jefferson Parkway (State Route 53) and Lake Monticello Road (State Route 618). (Attachment B)
- *Existing Zoning:* B-1, Business, General and A-1, Agricultural, General
- *Existing Land Use*: Vacant/wooded

Adjacent Land Uses: Adjacent properties are zoned A-1 and R-4.

*Comprehensive Plan:* Rivanna (Lake Monticello) Community Planning Area

*Zoning History:* A portion of this property was rezoned from A-1 to B-1 (conditional) on October 21, 2015 (ZMP 15:02).

#### Analysis:

The applicant is requesting sketch plan approval to construct phase 1 of a commercial shopping center to be known as "Colonial Circle" that will contain six buildings totaling 32,500 square feet on a 21.5-acre portion of property zoned B-1. The buildings would include a bank (financial institution), car wash, convenience store (gas station), pharmacy and retail stores. In accordance with Sec. 22-9-2.1 of the Fluvanna County Zoning Ordinance, all of the aforementioned uses are permitted by right.

A minimum building setback of 50' from adjoining agriculturally zoned parcels and a 25' parking setback is required per Sec. 22-9-6 of the Zoning Ordinance. The sketch plan is in compliance with these requirements.

(Attachment C)

#### Parking/Roads

Based on the submitted sketch plan, this development will be accessed from both Lake Monticello Road (State Route 618) and Thomas Jefferson Parkway (State Route 53) by way of five (5) entrances, three of them right-in/right-out.

The intersection of Lake Monticello Road and Thomas Jefferson Parkway is proposed to become a roundabout in the future as the result of a successful application in 2015 requesting state funding. VDOT has indicated construction is planned for 2018 or 2019. The development of this project will have to be coordinated with construction of the roundabout.

#### Landscaping/Screening

All landscaping should be in compliance with the Fluvanna County Zoning Ordinance. All parking lots of five (5) or more spaces must be screened from view of public roads, rights-of-way, and adjacent properties. Shade trees are required in the parking islands and at the ends of all parking bays. In accordance with Sec. 22-11-3 (b) of the Zoning Ordinance, screening from adjacent business, residential and agricultural districts shall be required.

#### Signage & Outdoor Lighting

No details as to proposed signs are available at this time. A separate sign permit will have to be filed and approved for any permanent signs.

Approximate locations of outdoor parking lot lighting have not been shown on the sketch plan, but will be required on the final site plan in accordance with Sec. 22-23-6(Q). of the Zoning Ordinance. All site lighting must be fully shielded and use full cut-off fixtures, in accordance with Sec. 22-25-5.

#### Stormwater Management

An erosion and sediment control plan would also be required for review and approval prior to the issuance of any land disturbing permit.

#### **Technical Review Committee:**

The following comments were generated from the November 10, 2016 Technical Review Committee meeting:

- 1. Planning Staff had no comments.
- 2. Fire Chief wanted to know if the project would be served by Aqua Water. He would like to see the project contain a couple hydrants and for travelways to be at least 18 feet in width. The applicant stated the travelways will be at least 24 feet in width.
- 3. Building Official had no comments.
- 4. Erosion and Sediment Control had no comments.
- 5. Health Dept. had no comments since the proposal states water and sewer will be provided by Aqua Virginia.
- 6. VDOT: Official comments have not been received at the date of this report. VDOT did not express any objections or concerns with the proposed project at the TRC meeting.

#### **Conclusion:**

The submitted sketch plan appears to meet the sketch plan requirements of Section 22-23-8.A of the Fluvanna County Zoning Ordinance. Prior to final approval, a site development plan meeting the requirements of Sections 23-26 of the Fluvanna County Zoning Ordinance must be submitted for staff review and approval.

#### **Recommended Conditions:**

- 1. Meeting all final site plan requirements which include, but are not limited to, providing parking, landscaping, tree protection, and outdoor lighting plans;
- 2. Meeting all VDOT requirements;
- 3. Meet all required Erosion and Sedimentation Control regulations.

#### **Suggested Motion:**

I move to approve SDP 16:17, a sketch plan request to construct a commercial shopping center on a 21.5-acre portion of Tax Map 8, Section A, Parcel A14A, subject to the conditions listed in the staff report.

#### Attachments:

- A Application
- B Aerial Vicinity Map
- C Site sketch plan

Copy:

<u>Applicant/Owner</u>: Steven L. & Codie C. Peters, 2390 Auburn Hill Farm, Charlottesville VA 22902 <u>Representative</u>: Shimp Engineering, 201 E Main St Suite M, Charlottesville, VA 22902, via email to Justin Shimp <u>Justin@Shimp-Engineering.com</u> File Authentisign ID: BBCBAED6-E957-4978-8682-3BC1C46E4642



### Attachment A

### COMMONWEALTH OF VIRGINIA COUNTY OF FLUVANNA Site Development Application

Owner of Record: Po	eters, Steven L	& Codie C	<b>Applicant of Record:</b>	Same as Owner
E911 Address: 2390 Au	burn Hill Frm C	harlottesville VA 229	E911 Address:	
Phone:	Fax:		Phone:	Fax:
Email:			Email:	
Representative: Sh	imp Engineerir	ng PC - Justin Shimp		ne other than the owner of record,
E911 Address: 201 E. N	ddress: 201 E. Main St. Suite M Charlottesville 22902 shall be filed with this application.		or all matters concerning the request	
Phone: <b>434-227-514</b>	0 Fax:		ls property in Agricultura	
Email: Justin@Shim	p-Engineering	.com	If Yes, what district:	
Tax Map and Parcel(s):	8(A)-A14A (r	portion) D	eed Book Reference: 7	99/429,
Acreage: 21.5 acres			eed Restrictions?   No	Yes (Attach copy)
Location: Intersection	of US 53 (Thom	as Jefferson PKWY) a	nd SR 618 (Lake Monticello	Road)
Description of Property:	vacant land			·
Proposed Structure:	shopping cen	ter - Phase 1 (see ske	etch plan)	
Dimensions of Building:	32,500 SF		Lighting Stand	ards on Site: 💿 No 🦳 Yes
# of Employees:	unknown	#	of Parking Spaces: 186	
Noise Limitations:	none			
I declare that the statem knowledge and belief. I application.	ents made and agree to confor	information given on t m fully to all terms of a	this application are true, full a any certificate or permit which	nd correct to the best of my h may be issued on account of this
Keith Smith, Agent fo	r Mr. Stevens	the Owner	KENTH SM	07724
Applicant Name (Please			Applicant Signature	·
		OFFICE	USE ONLY	
Date Received: 11-1-16		Fee Paid: \$ 150.00	Application #: S	DP 16 :017
Election District:		Planning Area:	Number of Lots:	
			: Time of Submittal	
Sketch Plan: \$150.0	00	Minor Plan: \$55		jor Plan: \$1,100.00
Health Department Subdiv	isian Deview	and a track of the second state of the second	re at Time of Review	
Street Sign Installation:	Ision Review:	\$250.00 + \$25.00   \$200.00 Per Inters	57	n Review \$50.00
Amendment of Plan		\$150.00		
Outdoor Lighting Plan Rev	iew*	\$ 50.00		
Landscape Plan Review*		\$ 50.00		
Tree Protection Plan Review	w*	\$ 50.00		Received
				NELEIVEL

Fluvanna County Department of Planning & Community Development * Box 540 * Palmyra, VA 22963 * (434)591-1910 * Fax (434)591-1910 This form is available on the Fluvanna County website: www.co.fluvanna.va.us

# Attachment A



NA

#### COMMONWEALTH OF VIRGINIA COUNTY OF FLUYANNA

# **Major Site Development Plan - Sketch Plan Checklist**

Developed from the Zoning Ordinance April 1, 2006

This checklist must be completed and submitted with the completed application. Any applications submitted without the completed checklist will be promptly returned to the applicant.


Project Name: COLONIAL CIRCLE - PHASE 1	COUNTY STAFF ONLY
Tax Map(s) and Parcel Number(s): TMP 8(A) - A 14A (21.5 ACRE)	Staff: Date Received:
Individual and Firm Completing Checklist: SHIMP ENGINEERING PORTION)	Date Reviewed:
Signature of Person Completing Checklist: 1. My Atta	
Date: 11-01-2010	Additional Notes:
<ul> <li>Administration:</li> <li>20 11" x17" and 3 full-size folded clearly legible blue or black line copies [22-23-8.1]</li> <li>After review by technical Review Committee, revisions may be required. If such revisions are required, 20 11"x17" and 3 full-size clearly legible blue or black line copies of the site plan will be required by the revision deadline indicated by staff (see attached permitting schedule) [22-23-8.A.2]</li> <li>Site Development Plan Application Fee (See attached fee schedule) [22-23-8.3]</li> <li>The sketch plan will convey the general concept of the proposed site development and shall only include the following:</li> <li>A general analysis of the site, showing existing slopes, drainageways, tree stands, site features and amenities to be preserved, conservation areas, historic features, &amp; the like [22-23-8.A.5.a]</li> <li>Approximate location and size of the buildings [22-23-8.A.5.b]</li> <li>General points of access [22-23-8.A.5.c]</li> <li>General street, roadway, and parking layouts [22-23-8.A.5.d]</li> <li>Any exterior lighting [22-23-8.A.5.e]</li> <li>LIGHTING PLAN TO BE PROUDED WITH FINAL SITE DEVELOPMENT PLAN</li> </ul>	Received Nov 0 1 2016 Fluvanna County

### SDP 16:17 Aerial Map

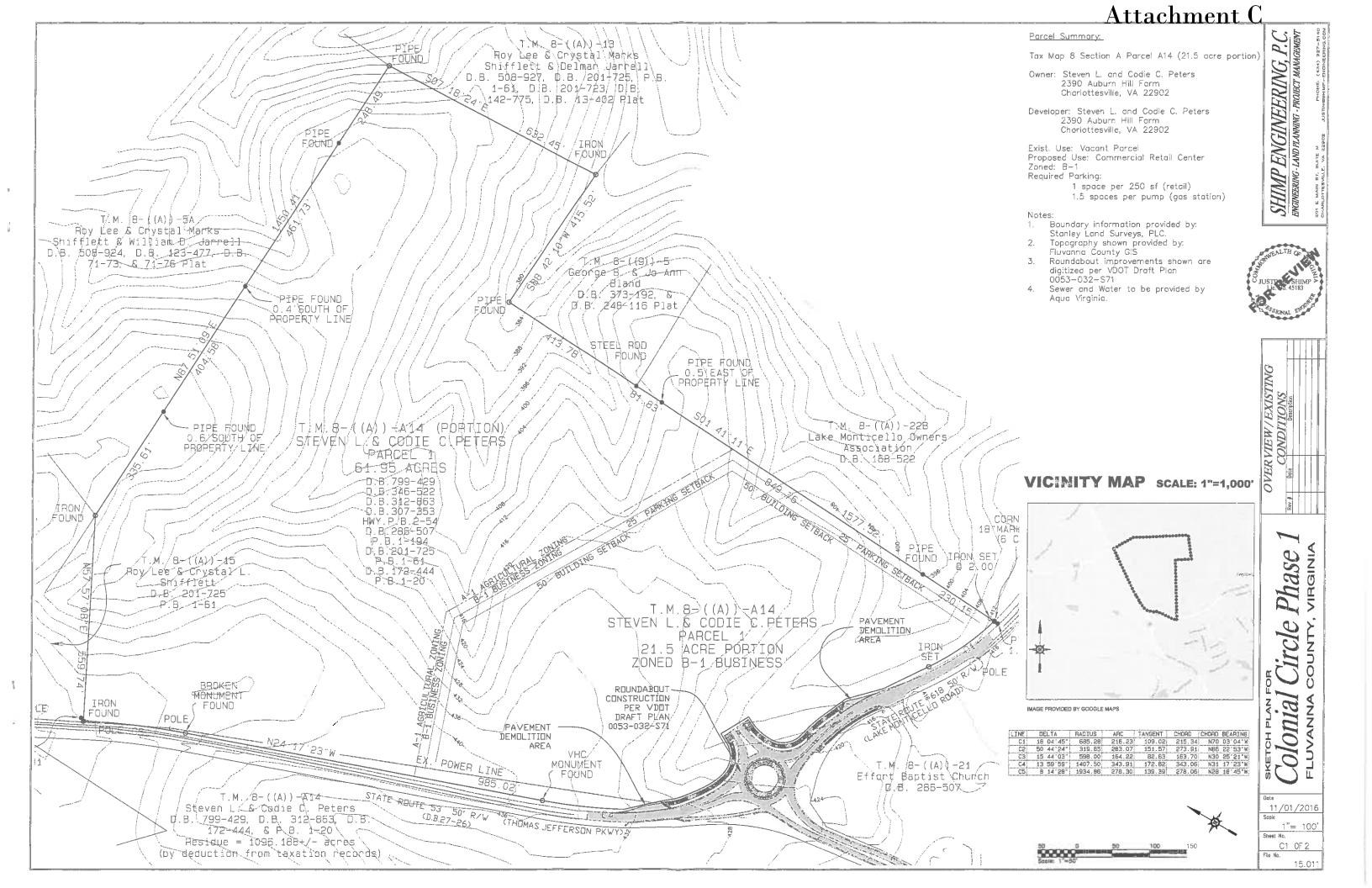
# Attachment B

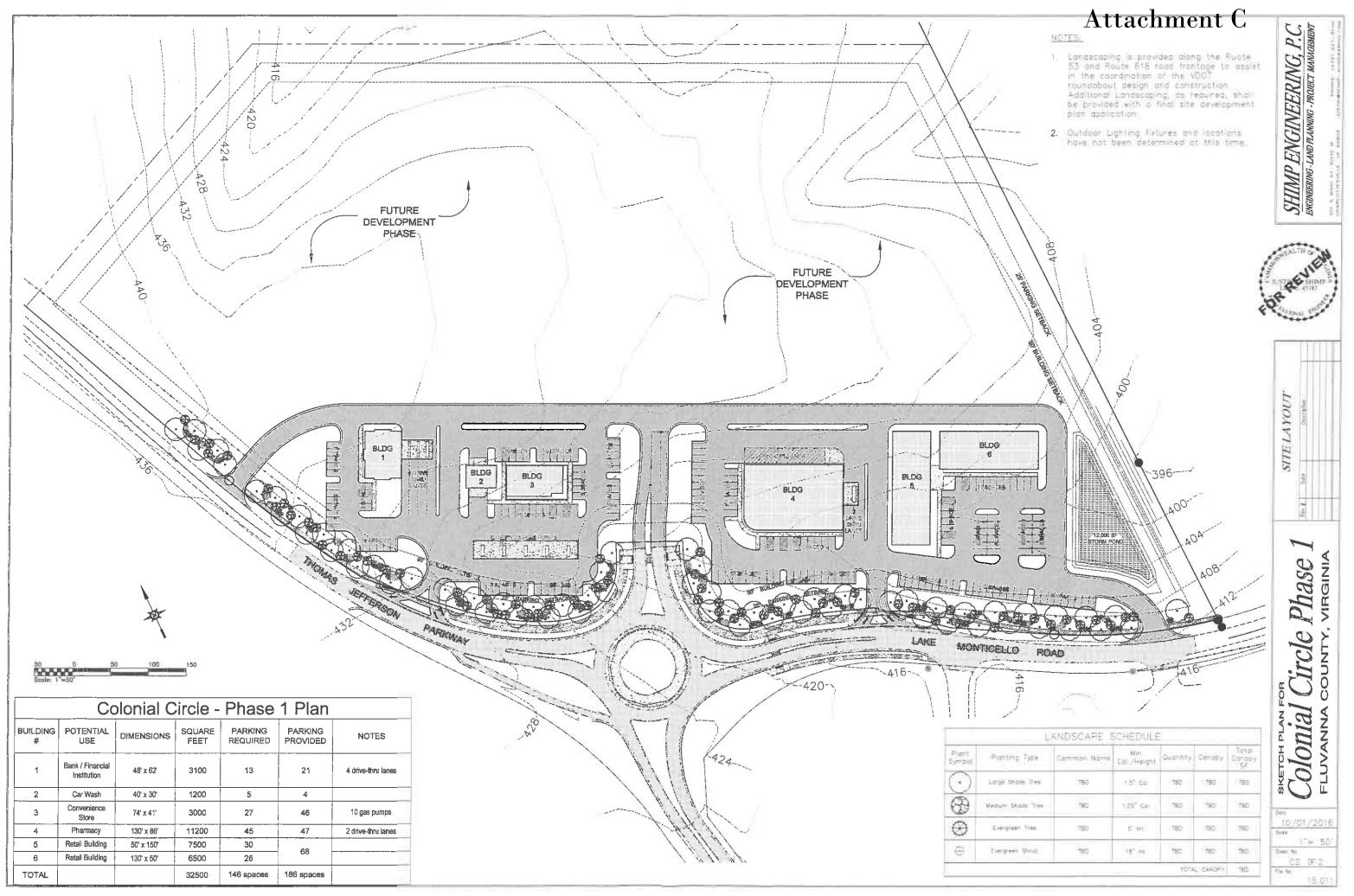


December 8, 2016



Source: Esri, DigitalGlobe, GeoEye, Earthstar Geographics, CNES/Airbus DS, USDA, USGS, AeroGRID, IGN, and the GIS User Community





### FLUVANNA COUNTY PLANNING COMMISSION ACTIONS TAKEN ON December 12, 2016

Mr. Gaines – Absent

Mr. Zimmer – Absent

Mr. O'Brien arrived at 7:10 p.m.

No.	Item- 7:00 pm Regular Meeting	Action
1	Minutes of November 14, 2016	<u>Commission Approved</u> 2-1-2 Mr. Lagomarsino Abstained Mr. Zimmer Absent Mr. Gaines Absent
2	Meeting Dates Realignment Proposal	<u>Commission Discussed;</u> No action required at this time.
3	SDP 16:16 Fluvanna Self Storage: Approval of a sketch plan request to construct two self-storage buildings with respect to 13.4 acres of Tax Map 9, Section A, Parcel 9. The affected property is located on the south side of Lake Monticello Road (State Route 618), approximately ½ mile west of the intersection of Lake Monticello Road and Ashlawn Boulevard (The Main Gate to Lake Monticello).	<u>Commission Approved</u> 3-0-2 Mr. Zimmer Absent Mr. Gaines Absent
4	SDP 16:17 Colonial Circle Phase 1: Approval of a sketch plan request to construct a 32,500 square foot shopping center on a 21.5-acre portion of Tax Map 8, Section A, Parcel A14A. The affected property is located on the north side of the intersection of Thomas Jefferson Parkway (State Route 53) and Lake Monticello Road (State Route 618).	<u>Commission Approved</u> 3-0-2 Mr. Zimmer Absent Mr. Gaines Absent